Press here to Email the ADS if not using Microsoft outlook when completed.

### State of New Jersey Department of Community Affairs **Annual Debt Statement**

1409	1409 Dover Town - County of Morris		Date Prepared:	<u>30-Jan-2013</u>
	Budget Year Ending: 31-Dec-2012	(Month-DD)	2012	(year)
Name:	Kelly Toohey	Phone:	973-366-2200	
Title:	Chief Financial Officer	Fax:	973-328-6524	
Address:	37 North Sussex Street	Email:		
	Dover, New Jersey 07801	CFO Cert #:	N-0615	

Kelly Toohey, being duly sworn, deposes and says: Deponent is the Chief Financial Officer of 1409 Dover Town -County of Morris here and in the statement hereinafter mentioned called the local unit. This Annual Debt Statement is a true statement of the debt condition of the local unit as of the date therein stated above and is computed as

provided by the Local Bond Law of New Jersey.

By checking this box, I am swearing that the above statement is true. ☑ (The Email function will not work until you acknowledge the above statement as true)	Gross Debt	Deduction	Net Debt
Total Bonds and Notes for Local School Purposes	\$ 7,880,000.00	\$ 7,880,000.00	\$ -
Total Bonds and Notes for Regional School Purposes	\$ 	\$ 	\$ 
Total Bonds and Notes for the Water Utility	\$ 3,654,639.48	\$ 3,654,639.48	\$ 
Total Bonds and Notes for the Parking Utility	\$ 806,020.00	\$ 806,020.00	\$ 
	\$ -	\$ -	\$ 
	\$ 	\$ 	\$ 
Municipal/County General Obligations	\$ 5,990,067.62	\$ 	\$ 5,990,067.62
2 <u>Total</u>	\$ 18,330,727.10	\$ 12,340,659.48	\$ 5,990,067.62

Equalized valuation basis (the average of the equalized valuations of real estate, including improvements and the assessed 3 valuation of class II railroad property of the local unit for the last 3 preceding years).

#### Year

2

1

	2010	Equalized Valuation Real Property with Improvements plus assessed valuation of Class II RR Property	\$ 1,515,002,067.00
	2011	Equalized Valuation Real Property with Improvements plus assessed valuation of Class II RR Property	\$ 1,480,450,083.00
	2012	Equalized Valuation Real Property with Improvements plus assessed valuation of Class IIRR Property	\$ 1,338,507,444.00
4	Equaliz	ed Valuation Basis - Average of (1), (2) and (3)	\$ 1,444,653,198.00
5	Net De	bt expressed as a percentage of such equalized valuation basis is: %	0.415%

### **BONDS AND NOTES FOR LOCAL SCHOOL PURPOSES**

]	Local School District Type (select one):	Type II
1 ′	Term Bonds	\$ -
2	Serial Bonds	
	(a) Issued	\$ 7,880,000.00
	(b) Authorized but not issued	\$ -
3 '	Temporary Notes	
	(a) Issued	\$ -
	(b) Authorized but not issued	\$ -

4 Total Bonds and Notes

7,880,000.00

\$

#### DEDUCTIONS APPLICABLE TO BONDS AND NOTES - FOR SCHOOL PURPOSES

Amounts held or to be held for the sole purpose of paying bonds and notes included above.

	Total Allowable Deduction	\$	7,880,000.00
9 10	Additional State School Building Aid Bonds (NJSA 18A:58-33.4(d)) Total Potential Deduction	\$	57,786,127.92
0	<ul> <li>3.00% Kindergarten or Grade 1 through Grade 8</li> <li>3.50% Kindergarten or Grade 1 through Grade 9</li> <li>4.00% Kindergarten or Grade 1 through Grade 12</li> </ul>		
8	% of average of equalized valuations \$ 1,444,653,198.00 4.00% \$ 57,786,127.92 Use applicable per centum as follows: 2.50% Kindergarten or Grade 1 through Grade 6 2.00% Kindergarten or Grade 1 through Grade 8	-	
7	Estimated proceeds of bonds and notes authorized but not issued where such proceeds will be used for the sole purpose of paying bonds and notes included in Line 4.	_	
6	purposes other than the payment of bonds and notes included in Line 4.		
5	Sinking funds on hand for bonds shown as Line 1 but not in excess of such bonds.		

#### **BONDS AND NOTES FOR REGIONAL SCHOOL PURPOSES 1**

	Regional School District			
1	TERM BONDS			
2	SERIAL BONDS			
	(a) Issued	\$ -		
	(b) Authorized but not issued	\$ -		
3	TEMPORARY BONDS AND NOTES			
	(a) Issued	\$ -		
	(b) Authorized but not issued	\$ -		
4	TOTAL OF REGIONAL SCHOOL BONDS AND NOTES		\$-	
	<b>DEDUCTIONS APPLICABLE TO BONDS AND NOTES - FOR SCHOOL</b> Amounts held or to be held for the sole purpose of paying bonds and notes included of		(Items 1, 2, 3, 5, 6	5)
5	Sinking funds on hand for bonds shown as Line 1, Page 2 of this statement but not in excess of such bonds.	\$ -		
6	Funds on hand in those cases where such funds cannot be diverted to purposes other than the payment of bonds and notes included in Line 4, Page 2	\$ -		
7	Estimated proceeds of bonds and notes authorized but not issued where such proceeds will be used for the sole purpose of paying bonds and notes included in	\$ -		
8	% of average of equalized valuations as stated in Line 5, Page 1 \$ 1,444,653,198.00		\$ -	
	Use applicable per centum as follows: (2.5% K/1-6, 3.0% K/1-8, 3.5% K/1-9, 4.0% K	5/1-12)		
9	Additional State School Building Aid Bonds (NJSA 18A:58-33.4(d))	\$ -		
10	Total Potential Deduction		\$	
	Total Allowable Deduction		\$ -	_
				_

NJSA 40A:2-43 reads in part as follows: " Gross debt of a municipality shall also include that amount of the total of all the bonds and notes issued and authorized but not issued by any school district including the area of the municipality, which results from the application to such total of the ratio which the equalized valuation basis of the municipality bears to the sum of the equalized valuation basis of each municipality in any such school district."

#### COMPUTATION OF REGIONAL AND/OR CONSOLIDATED SCHOOL DISTRICT DEBT

% OF VALUATIONS APPORTIONED TO	EACH MUNICIPALIT	Y	APPORT	IONMENT OF DEBT	- Dec. 31 2012
Municipality	Average Equalized	%	Serial Bonds	Temp. Bond-	Authorized
	Valuations		Issued	Notes Issued	But not Issued
	\$ -	0.00%	\$ -	\$ -	\$ -
	\$ -	0.00%	\$-	\$ -	\$ -
	\$ -	0.00%	\$-	\$ -	\$ -
	\$-	0.00%	\$-	\$ -	\$ -
	\$-	0.00%	\$-	\$ -	\$ -
	\$-	0.00%	\$-	\$ -	\$ -
	\$-	0.00%	\$-	\$ -	\$ -
	\$-	0.00%	\$-	\$ -	\$ -
	\$-	0.00%	\$-	\$ -	\$ -
	\$-	0.00%	\$-	\$ -	\$ -
	\$-	0.00%	\$-	\$ -	\$ -
	\$-	0.00%	\$-	\$ -	\$ -
	\$-	0.00%	\$-	\$ -	\$ -
	\$-	0.00%	\$-	\$ -	\$ -
	\$ -	0.00%	\$ -	\$ -	\$ -
Totals	\$-	0.00%	\$ -	\$ -	\$-

#### BONDS AND NOTES FOR REGIONAL SCHOOL PURPOSES 2

	Regional School District		
1	TERM BONDS		
2	SERIAL BONDS		
	(a) Issued	\$-	
	(b) Authorized but not issued	\$-	
3	TEMPORARY BONDS AND NOTES		
	(a) Issued	\$ -	
	(b) Authorized but not issued	\$-	
4	TOTAL OF REGIONAL SCHOOL BONDS AND NOTES		\$ -
	<b>DEDUCTIONS APPLICABLE TO BONDS AND NOTES - FOR SCHOOL</b> Amounts held or to be held for the sole purpose of paying bonds and notes included on		(Items 1, 2, 3, 5, 6)
5	Sinking funds on hand for bonds shown as Line 1, Page 2 of this statement but not in excess of such bonds.	\$ -	
6	Funds on hand in those cases where such funds cannot be diverted to purposes other than the payment of bonds and notes included in Line 4, Page 2	\$ -	
7	Estimated proceeds of bonds and notes authorized but not issued where such proceeds will be used for the sole purpose of paying bonds and notes included in	\$ -	
8	% of average of equalized valuations as stated in Line 5, Page 1 \$ 1,444,653,198.00	0.00%	\$ -
	Use applicable per centum as follows: (2.5% K/1-6, 3.0% K/1-8, 3.5% K/1-9, 4.0% K/	1-12)	
9	Additional State School Building Aid Bonds (NJSA 18A:58-33.4(d))	\$	
10	Total Potential Deduction		\$-
	Total Allowable Deduction		\$ -

NJSA 40A:2-43 reads in part as follows: " Gross debt of a municipality shall also include that amount of the total of all the bonds and notes issued and authorized but not issued by any school district including the area of the municipality, which results from the application to such total of the ratio which the equalized valuation basis of the municipality bears to the sum of the equalized valuation basis of each municipality in any such school district."

#### COMPUTATION OF REGIONAL AND/OR CONSOLIDATED SCHOOL DISTRICT DEBT

% OF VALUATIONS APPORTIONED TO	EACH MUNICIPALIT	Y	APPORT	TONMENT OF DEBT	- Dec. 31 2012
Municipality	Average Equalized	%	Serial Bonds	Temp. Bond-	Authorized
	Valuations		Issued	Notes Issued	But not Issued
	\$ -	0.00%	\$ -	\$ -	\$ -
	\$ -	0.00%	\$-	\$ -	\$ -
	\$-	0.00%	\$-	\$ -	\$ -
	\$-	0.00%	\$-	\$ -	\$ -
	\$ -	0.00%	\$-	\$-	\$ -
	\$ -	0.00%	\$-	\$-	\$ -
	\$-	0.00%	\$-	\$ -	\$ -
	\$-	0.00%	\$-	\$ -	\$ -
	\$-	0.00%	\$-	\$ -	\$ -
	\$-	0.00%	\$-	\$ -	\$ -
	\$-	0.00%	\$-	\$ -	\$ -
	\$-	0.00%	\$-	\$ -	\$ -
	\$ -	0.00%	\$-	\$ -	\$ -
	\$-	0.00%	\$-	\$-	\$ -
	\$ -	0.00%	\$-	\$ -	\$ -
Totals	\$-	0.00%	\$ -	\$ -	\$ -

IV.	Water	Utility										
1.	Term bonds		\$ -									
2.	Serial bonds											
	(a)	Issued	\$ 2,470,575.00									
	(b)	Authorized but not issue	\$ -									
3	Bond Anticip	bation Notes										
	(a)	Issued	\$ 270,750.00									
	(b)	Authorized but not issued	\$ 377,848.35									
4	Capital Notes	s (N.J.S.A. 40A:2-8)										
	(a)	Issued	\$ -									
	(b)	Authorized but not issued	\$ -									
5	Other											
	(a)	Issued	\$ 535,466.13									
	(b)	Authorized but not issued	\$ -									
6	Total			\$	\$ \$	\$ 3,65	\$ 3,654,63	\$ 3,654,639	\$ 3,654,639.4	\$ 3,654,639.4	\$ 3,654,639.4	\$ 3,654,639.48

1.	Total Cash I	Receipts f	from Fees, Rents or Other Charges for	r Year			\$	2,507,423.23
2.	Operating an	nd Mainte	enance Cost			\$ 2,002,572.50		
3.	Debt Service	e					•	
		(a)	Interest	\$	119,356.18			
		(b)	Notes	\$	-			
		(c)	Serial Bonds	\$	215,000.00			
		(d)	Sinking Fund Requirements	\$	36,337.70			
4.	Debt Service	e per Cur	rent Budget (N.J.S.A. 40A:2-52)					
		(a)	Interest on Refunding Bonds	\$	-			
		(b)	Refunding Bonds	\$	-			
5.	Anticipated	Deficit ir	Dedicated Assessment Budget	\$	-			
6.	Total Debt S	Service				\$ 370,693.88		
7.	Total Deduc	tions (Li	ne 2 plus Line 6)				\$	2,373,266.38
8.	Excess in Re	evenues (	Line 1 minus Line 7)				\$	134,156.85
9.	Deficit in Re	evenues (	Line 7 minus Line 1)				\$	-
10.	Total Debt S	Service (I	Line 6)				\$	370,693.88
11.	Deficit (sma	ller of Li	ne 9 or Line 10)				\$	-
	If Excess in	Revenue	s (Line 8) all Utility Debt is Deductib	ole				
(a)	Gross	Water	System Debt			\$ 3,654,639.48		
(b)	Less: Defic	it (Capita	lized at 5%), (Line 9 or line 11)				•	
	\$		- times 20			\$ -		
(c)	Deduction					\$ -	-	
(d)	Plus: Cash h	eld to Pa	y Bonds and Notes included in 2 (a) a	above		\$ -		
(e)	Total Dedu	ction (De	eficit in revenues)			\$ -		
	<u>Total Allow</u>	able Dec	luction				\$	3,654,639.48

IV	Parking	Util	lity			
1.	Term bonds			\$	-	
2.	Serial bonds					
	(a)	Issued		\$	-	
	(b)	Authorized but not issue		\$	-	
3	Bond Anticip	ation Notes				
	(a)	Issued		\$	806,020.00	
	(b)	Authorized but not issued		\$	-	
4	Capital Note	s (N.J.S.A. 40A:2-8)				
	(a)	Issued		\$	-	
	(b)	Authorized but not issued		\$	-	
5	Other					
	(a)	Issued		\$	-	
	(b)	Authorized but not issued		\$	_	
6	Total					\$ 806,0

1.	Total Casl	n Receipts f	from Fees, Rents o	r Other Charges fo	or Year				\$	380,158.16
2.	Operating	and Mainte	enance Cost				\$	197,961.00		
3.	Debt Serv	ice								
		(a)	Interest		\$	13,596.35				
		(b)	Notes		\$	15,000.00				
		(c)	Serial Bonds		\$	-				
		(d)	Sinking Fund I	Requirements	\$	-				
4.	Debt Serv	ice per Cur	rrent Budget (N.J.S	.A. 40A:2-52)			-			
		(a)	Interest on Ref	funding Bonds	\$	-				
		(b)	Refunding Bor	nds	\$	-				
5.	Anticipate	d Deficit in	n Dedicated Assess	ment Budget	\$	-				
6.	Total Deb	t Service					\$	28,596.35		
7.	Total Ded	uctions (Li	ne 2 plus Line 6)						\$	226,557.35
8.	Excess in	Revenues (	Line 1 minus Line	7)					\$	153,600.81
9.	Deficit in	Revenues (	Line 7 minus Line	1)					\$	-
10.	Total Deb	t Service (I	Line 6)						\$	28,596.35
11.	Deficit (sr	naller of Li	ine 9 or Line 10)						\$	-
	If Excess i	in Revenue	es (Line 8) all Utilit	y Debt is Deducti	ble					
(a)	Gross	Parkin	g S	ystem Debt			\$	806,020.00		
(b)	Less: Def		alized at 5%), (Line					,		
	\$			mes 20			\$	-		
(c)	Deduction	l					\$	-	•	
(d)	Plus: Cash	held to Pa	y Bonds and Notes	included in 2 (a)	above		\$	-		
(e)			eficit in revenues				\$	-		
	<u>Total Allo</u>	owable Dec	duction						\$	806,020.00


IV.	None		Utility		
1.	Term bonds			\$ -	
2.	Serial bonds				
	(a)	Issued		\$ -	
	(b)	Authorized but not issue		\$ -	
3	Bond Anticip	oation Notes			
	(a)	Issued		\$ -	
	(b)	Authorized but not issued		\$ -	
4	Capital Note	s (N.J.S.A. 40A:2-8)			
	(a)	Issued		\$ -	
	(b)	Authorized but not issued	l	\$ -	
5	Other				
	(a)	Issued		\$ -	
	(b)	Authorized but not issued	l	\$ -	
6	Total				
					-

1.	Total Cash Receipts	from Fees, Rents or Other Charges for	r Year		\$	-
2.	Operating and Maint	enance Cost			\$ -	
3.	Debt Service					
	(a)	Interest	\$	-		
	(b)	Notes	\$	-		
	(c)	Serial Bonds	\$	-		
	(d)	Sinking Fund Requirements	\$	-		
4.	Debt Service per Cur	rrent Budget (N.J.S.A. 40A:2-52)				
	(a)	Interest on Refunding Bonds	\$	-		
	(b)	Refunding Bonds	\$	-		
5.	Anticipated Deficit in	n Dedicated Assessment Budget	\$	-		
6.	Total Debt Service				\$ -	
7.	Total Deductions (Li	ne 2 plus Line 6)			 \$	-
8.	Excess in Revenues	(Line 1 minus Line 7)			\$	-
9.	Deficit in Revenues	(Line 7 minus Line 1)			\$	-
10.	Total Debt Service (I	Line 6)			\$	-
11.	Deficit (smaller of L	ine 9 or Line 10)			\$	-
	If Excess in Revenue	es (Line 8) all Utility Debt is Deductib	le			
(a)	Gross None	System Debt			\$ -	
(b)	Less: Deficit (Capita	alized at 5%), (Line 9 or line 11)				
	\$	times 20			\$ -	
(c)	Deduction				\$ -	
(d)	Plus: Cash held to Pa	y Bonds and Notes included in 2 (a) a	above		\$ -	
(e)	Total Deduction (D	eficit in revenues)			\$ -	
		1. 4.			¢	
	Total Allowable De	auction			\$	-

IV.	None		Utility	
1.	Term bonds			\$ -
2.	Serial bonds			
	(a)	Issued		\$ -
	(b)	Authorized but not issue		\$ -
3	Bond Anticip	pation Notes		
	(a)	Issued		\$ -
	(b)	Authorized but not issued	d	\$ -
4	Capital Note	s (N.J.S.A. 40A:2-8)		
	(a)	Issued		\$ -
	(b)	Authorized but not issued	d	\$ -
5	Other			
	(a)	Issued		\$ -
	(b)	Authorized but not issued	d	\$ -
6	Total			

1.	Total Cash Receipt	s from Fees, Rents or	Other Charges for Y	Year			\$	-
2.	Operating and Main	ntenance Cost				\$ -		
3.	Debt Service						-	
	(a)	Interest		\$	-			
	(b)	Notes		\$	-			
	(c)	Serial Bonds		\$	-			
	(d)	Sinking Fund R	lequirements	\$	-			
4.	Debt Service per C	urrent Budget (N.J.S.	A. 40A:2-52)			-		
	(a)	Interest on Refu	unding Bonds	\$	-			
	(b)	Refunding Bon	ds	\$	-			
5.	Anticipated Deficit	in Dedicated Assessi	ment Budget	\$	-			
6.	Total Debt Service					\$ -	_	
7.	Total Deductions (I	Line 2 plus Line 6)					\$	-
8.	Excess in Revenues	(Line 1 minus Line	7)				\$	-
9.	Deficit in Revenues	(Line 7 minus Line	1)				\$	-
10.	Total Debt Service	(Line 6)					\$	-
11.	Deficit (smaller of	Line 9 or Line 10)					\$	-
	If Excess in Revenu	es (Line 8) all Utility	Debt is Deductible					
(a)	Gross None	Sy	vstem Debt			\$ -	_	
(b)	Less: Deficit (Capi	talized at 5%), (Line	9 or line 11)					
	\$	tir	nes 20			\$ -	_	
(c)	Deduction					\$ -		
(d)	Plus: Cash held to I	Pay Bonds and Notes	included in 2 (a) ab	ove		\$ -		
(e)	Total Deduction (	Deficit in revenues)				\$-	_	
	<u>Total Allowable D</u>	eduction					\$	-

### **OTHER BONDS, NOTES AND LOANS - Page 1**





#### **Total Term Bonds**

#### 2 SERIAL BONDS (state purposes separately)

#### (a) Issued

) Issued				
(1)	General Improvement Bonds 2003	\$ 595,000.00		
(2)	General Improvement Bonds 2007A	\$ 1,505,000.00		
(3)		\$ -		
(4)		\$ -		
(5)		\$ -		
(6)		\$ -		
(7)		\$ -		
(8)		\$ -		
(9)		\$ -		
(10)		\$ -		
(11)		\$ -		
(12)		\$ -		
(13)		\$ -		
(14)		\$ -		
(15)		\$ -		
(16)		\$ -		
(17)		\$ -		
(18)		\$ -		
(19)		\$ -		
(20)		\$ -		
(21)		\$ -		
(22)		\$ -		
(23)		\$ -		
(24)		\$ -		
(25)		\$ -		
(26)		\$ -		
(27)		\$ -		
(28)		\$ -		
(29)		\$ -		
(30)		\$ -		
(31)		\$ -		
(32)		\$ -	-	
(33)		\$ -		
(34)		\$ -		
(35)		\$ -	-	
Total Seri	al Bonds Issued		\$ 2,100	),00

\$

\$

\$

\$

\$



\_

-

\_


-

-

\$

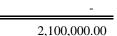
\$





**Total Serial Bonds Authorized but not Issued** 

3 Total Serial Bonds Issued and Authorized but not Issued



### OTHER BONDS, NOTES AND LOANS - Page 2

# 4 BOND ANTICIPATION NOTES (state purposes separately) (a) Issued

arious General Improvements	\$ 929,879.00
arious General Improvements	\$ 706,750.00
cquisition of Police and Fire Equipment	\$ 180,500.00
arious General Improvements	\$ 676,400.00
arious General Improvements	\$ 1,368,000.00
d Anticipation Notes Issued	

### **OTHER BONDS, NOTES AND LOANS - Page 3a**

### 4 BOND ANTICIPATION NOTES (state purposes separately)

### (b) Authorized but not issued

Authorized but not issued									
(1)	Various General Improvements	\$	449.00						
(2)									
(3)									
(4)									
(5)									
(6)									
(7)									
(8)									
(9)									
(10)									
(11)									
(12)									
(13)									
(14)									
(15)									
(16)									
(17)									
(18)									
(19)									
(20)									
(21)									
(22)									
(23)									
(24)									
(25)									
(26)									
(27)									
(28)									
(29)									
(30)									
(31)									
(31)									
(32)									
(33)									
(34)									
(35)									
(36)									
(37)									
(38)									
(39)									
(40)									
(41)									
(42)									
(43)									
(44)									
(45)									

### **OTHER BONDS, NOTES AND LOANS - Page 3b**

4 BOND ANTICIPATION NOTES (state purposes separately)

Authorized but not issued (Continued)(46)	
(47)	
(48)	
(49)	
(50)	
(51)	
(52)	
(53)	
(54)	
(55)	
(56)	
(57)	
(58)	
(59)	
(60)	
(60)	
(61) (62)	
(62)	
(63)	
(65)	
(66)	
(67)	
(67) (68)	
(69)	
(70)	
(71)	
(72)	
(73)	
(74)	
(75)	
(76)	
(77)	
(78)	
(79)	
(80)	
(81)	
(82)	
(83)	
(84)	
(85)	
(86)	
(87)	
(88)	
Bond Anticipation Notes Authorized but not Issued	\$ 449.00

### **OTHER BONDS, NOTES AND LOANS - Page 4**

#### 6 MISCELLANEOUS BONDS, NOTES AND LOANS

(not including Tax Anticipation Notes, Emergency Notes, Special Emergency Notes and Utility Revenue Notes) (a) Issued

(1)	Capital Notes (N.J.S.A. 40A:2-8)		
(2)	Bonds issued by another Public Body Guaranteed by the Municipality		
(3)	Green Trust Loans		
(4)	Infrastructure Trust		
(5)	Morris County Improvement Authority Lease Payable	\$ 28,089.62	
Misc	ellaneous Bonds, Notes and Loans Issued		\$ 28,089.62
(b) Autho	prized but not issued		
(1)	Capital Notes (N.J.S.A. 40A:2-8)		
(2)	Bonds issued by another Public Body Guaranteed by the Municipality		
(3)			
(4)			
(5)			
Misc	ellaneous Bonds and Notes Authorized but not Issued		\$ -
Total Miscel	laneous Bonds, Notes and Loans Issued and Authorized but not Issue	d	\$ 28,089.62

#### DEDUCTIONS APPLICABLE TO OTHER BONDS AND NOTES

1. Amounts held or to be held for the sole purpose of paying general bonds and notes included

	(a)	Sinking funds on hand	for term bonds				
		(1)		\$	-		
						\$	-
		Funds on hand (includi	ing proceeds of bonds a	nd notes held	to pay other		
	(b)		ose cases where such fu				
			e payment of bonds and				
		(1)		\$	-		
		(2)		\$	-	-	
		(3)		\$	_	-	
						\$	-
		Estimated proceeds of	bonds and notes author	ized but not is	ssued where		
	(c)	_	used for the sole purpos				
		(1)		\$	-		
		(2)		\$	-		
		(3)		\$	-		
						\$	-
	(d)		om other public authori				
	(u)	payment of any part of	the gross debt not othe	rwise deductil	ble		
		(1)		\$	-	-	
		(2)		\$	-		
						\$	-
_	~					•	
2.	Bonds authoria	orized by another Public	Body to be guaranteed	by the munic	ipality	\$	-
	Ponda issue	d and bonds authorized	by not issued to most a	ach grants in a	aid for		
3.		nority, redevelopment ag	-	-			
5.	-	.S.A. 55:14B-4.1(d)]	series of manierpanes a		an puolie	\$	_
	Bonds issue	d and bonds authorized	but not issued - Capital	projects for C	County		
4.		.J.S.A. 18A:64A-22.1 to				\$	-
5.	Refunding I	Bonds (N.J.S.A 40A:2-52	2)				
		(1)		\$	-		
		(2)		\$	-	_	
						\$	-
To	tal Deductio	ns Applicable to Other	Bonds and Notes			\$	-

### Bonds authorized/issued by another Public Body to be guaranteed by the municipality

\$ \$ \$ \$ \$ \$	
\$ \$	
\$	
\$	
¢	
\$	
\$	
\$	
\$	
\$	
ф ф	
<u>۵</u>	
\$	
\$	
\$	
\$	
\$	
\$	
\$	
\$	
\$	
\$	
\$	
\$	
\$	
\$	
\$	
	\$         \$ <td< td=""></td<>

Total Bonds and Notes authorized/issued by another Public Body to be<br/>guaranteed by the municipality\$

-

### SPECIAL DEBT STATEMENT BORROWING POWER AVAILABLE UNDER NJSA 40A:2-7(f)

. Balance of debt incurring capacity December 31, 2011 (NJSA 40:1-16(d))			\$ -
2. Obligations heretofore authorized during 2012 in excess of debt limitation and pursuant to:			
(a)	NJSA 40A:2-7, paragraph (d)	\$ -	
(b)	NJSA 40A:2-7, paragraph (f)	\$ -	
(c)	NJSA 40A:2-7, paragraph (g)	\$ -	
	Total		\$ -
3. Less 2012 authorizations repealed during 2012		\$ -	
4. Net authorizations during 2012			\$ -
Balance of debt inco	urring capacity December 31, 2012	(NJSA 40:1-16(d))	\$ -
	Obligations heretofo excess of debt limits (a) (b) (c) Less 2012 authoriza Net authorizations o	Obligations heretofore authorized during 2012 in excess of debt limitation and pursuant to: (a) NJSA 40A:2-7, paragraph (d) (b) NJSA 40A:2-7, paragraph (f) (c) NJSA 40A:2-7, paragraph (g) Total Less 2012 authorizations repealed during 2012 Net authorizations during 2012	Obligations heretofore authorized during 2012 in excess of debt limitation and pursuant to: (a) NJSA 40A:2-7, paragraph (d) \$ - (b) NJSA 40A:2-7, paragraph (f) \$ - (c) NJSA 40A:2-7, paragraph (g) \$ - Total Less 2012 authorizations repealed during 2012

## **Obligations NOT Included in Gross Debt**

apital Lea	ses and Other Comittments	
(1)		\$ -
(2)		\$ -
(3)		\$ -
(4)		\$ -
(5)		\$ -
(6)		\$ -
(7)		\$ -
(8)		\$ -
(9)		\$ -
(10)		\$ -
(11)		\$ -
(12)		\$ -
(13)		\$ -
(14)		\$ -
(15)		\$ -
(16)		\$ -
(17)		\$ -
(18)		\$ -
(19)		\$ -
(1) (20)		\$ -
(20)		\$
(21) (22)		\$ -
(22)		\$ -
		\$ -
(24)		\$ -
(25)		\$ -
(26)		\$ -
(27)		\$ -
(28)		\$ -
(29)		-
(30)		\$ -
(31)		\$ -
(32)		\$ -
(33)		\$ -
(34)		\$ -
(35)		\$ -
(36)		\$ -
(37)		\$ -
(38)		\$ -
(39)		\$ -
(40)		\$ -
(41)		\$ -
(42)		\$ -
(43)		\$ -
(44)		\$ -
(45)		\$ -
(46)		\$ -
(47)		\$ -
(48)		\$ -
(49)		\$ -
(50)		\$ -

\$ -

# **Obligations NOT Included in Gross Debt** 2 Guarantees NOT included in Gross Debt - Public and Private

\$	-
\$	-
\$	-
\$	-
\$	-
\$	-
\$	-
\$	-
\$	_
\$	-
\$	_
\$	_
\$	
\$	
\$	-
\$	-
\$	
 \$	-
	-
\$	-
\$	-
\$	-
\$	-
\$	-
\$	-
\$	-
\$	-
\$	-
\$	-
\$	-
\$	-
\$	-
\$	-
\$	-
\$	-
\$	-
\$	-
\$	-
\$	-
\$	_
\$	-
\$	-
\$	_
\$	-
\$	_
 \$	
\$	-
	-
 \$	-
 \$	-
\$	-
and Private	-

-

0100 Atlantic County - County of Atlantic 0101 Absecon City - County of Atlantic 0102 Atlantic City City - County of Atlantic 0103 Brigantine City - County of Atlantic 0104 Buena Borough - County of Atlantic 0105 Buena Vista Township - County of Atlantic 0106 Corbin City City - County of Atlantic 0107 Egg Harbor City - County of Atlantic 0108 Egg Harbor Township - County of Atlantic 0109 Estell Manor City - County of Atlantic 0110 Folsom Borough - County of Atlantic 0111 Galloway Township - County of Atlantic 0112 Hamilton Township - County of Atlantic 0113 Hammonton Town - County of Atlantic 0114 Linwood City - County of Atlantic 0115 Longport Borough - County of Atlantic 0116 Margate City - County of Atlantic 0117 Mullica Township - County of Atlantic 0118 Northfield City - County of Atlantic 0119 Pleasantville City - County of Atlantic 0120 Port Republic City - County of Atlantic 0121 Somers Point City - County of Atlantic 0122 Ventnor City City - County of Atlantic 0123 Weymouth Township - County of Atlantic 0200 Bergen County - County of Bergen 0201 Allendale Borough - County of Bergen 0202 Alpine Borough - County of Bergen 0203 Bergenfield Borough - County of Bergen 0204 Bogota Borough - County of Bergen 0205 Carlstadt Borough - County of Bergen 0206 Cliffside Park Borough - County of Bergen 0207 Closter Borough - County of Bergen 0208 Cresskill Borough - County of Bergen 0209 Demarest Borough - County of Bergen 0210 Dumont Borough - County of Bergen 0211 Elmwood Park Borough - County of Bergen 0212 East Rutherford Borough - County of Bergen 0213 Edgewater Borough - County of Bergen 0214 Emerson Borough - County of Bergen 0215 Englewood City - County of Bergen 0216 Englewood Cliffs Borough - County of Bergen 0217 Fair Lawn Borough - County of Bergen 0218 Fairview Borough - County of Bergen 0219 Fort Lee Borough - County of Bergen 0220 Franklin Lakes Borough - County of Bergen

0100	Atlantic	Country
0100		County
0101	Absecon	City
0102	Atlantic City	City
0103	Brigantine	City
0104	Buena	Borough
0105	Buena Vista	Township
0106	Corbin City	City
0107	Egg Harbor	City
0108	Egg Harbor	Township
0109	Estell Manor	City
0110	Folsom	Borough
0111	Galloway	Township
0112	Hamilton	Township
0113	Hammonton	Town
0114	Linwood	City
0115	Longport	Borough
0116	Margate	City
0117	Mullica	Township
0118	Northfield	City
0119	Pleasantville	City
0120	Port Republic	City
0121	Somers Point	City
0122	Ventnor City	City
0123	Weymouth	Township
0200	Bergen	County
0201	Allendale	Borough
0202	Alpine	Borough
0203	Bergenfield	Borough
0204	Bogota	Borough
0205	Carlstadt	Borough
0206	Cliffside Park	Borough
0207	Closter	Borough
0208	Cresskill	Borough
0209	Demarest	Borough
0210	Dumont	Borough
0211	Elmwood Park	Borough
0212	East Rutherford	Borough
0213	Edgewater	Borough
0214	Emerson	Borough
0215	Englewood	City
0216	Englewood Cliffs	Borough
0217	Fair Lawn	Borough
0218	Fairview	Borough
0219	Fort Lee	Borough
0220	Franklin Lakes	Borough

0221 Garfield City - County of Bergen	0221	Garfield	City
0222 Glen Rock Borough - County of Bergen	0222	Glen Rock	Borough
0223 Hackensack City - County of Bergen	0223	Hackensack	City
0224 Harrington Park Borough - County of Bergen	0224	Harrington Park	Borough
0225 Hasbrouck Heights Borough - County of Bergen	0225	Hasbrouck Height	Borough
0226 Haworth Borough - County of Bergen	0226	Haworth	Borough
0227 Hillsdale Borough - County of Bergen	0227	Hillsdale	Borough
0228 Ho-Ho-Kus Borough - County of Bergen	0228	Ho-Ho-Kus	Borough
0229 Leonia Borough - County of Bergen	0229	Leonia	Borough
0230 Little Ferry Borough - County of Bergen	0230	Little Ferry	Borough
0231 Lodi Borough - County of Bergen	0231	Lodi	Borough
0232 Lyndhurst Township - County of Bergen	0232	Lyndhurst	Township
0233 Mahwah Township - County of Bergen	0233	Mahwah	Township
0234 Maywood Borough - County of Bergen	0234	Maywood	Borough
0235 Midland Park Borough - County of Bergen	0235	Midland Park	Borough
0236 Montvale Borough - County of Bergen	0236	Montvale	Borough
0237 Moonachie Borough - County of Bergen	0237	Moonachie	Borough
0238 New Milford Borough - County of Bergen	0238	New Milford	Borough
0239 North Arlington Borough - County of Bergen	0239	North Arlington	Borough
0240 Northvale Borough - County of Bergen	0240	Northvale	Borough
0241 Norwood Borough - County of Bergen	0241	Norwood	Borough
0242 Oakland Borough - County of Bergen	0242	Oakland	Borough
0243 Old Tappan Borough - County of Bergen	0243	Old Tappan	Borough
0244 Oradell Borough - County of Bergen	0244	Oradell	Borough
0245 Palisades Park Borough - County of Bergen	0245	Palisades Park	Borough
0246 Paramus Borough - County of Bergen	0246	Paramus	Borough
0247 Park Ridge Borough - County of Bergen	0247	Park Ridge	Borough
0248 Ramsey Borough - County of Bergen	0248	Ramsey	Borough
0249 Ridgefield Borough - County of Bergen	0249	Ridgefield	Borough
0250 Ridgefield Park Village - County of Bergen	0250	Ridgefield Park	Village
0251 Ridgewood Village - County of Bergen	0251	Ridgewood	Village
0252 River Edge Borough - County of Bergen	0252	River Edge	Borough
0253 River Vale Township - County of Bergen	0253	River Vale	Township
0254 Rochelle Park Township - County of Bergen	0254	Rochelle Park	Township
0255 Rockleigh Borough - County of Bergen	0255	Rockleigh	Borough
0256 Rutherford Borough - County of Bergen	0256	Rutherford	Borough
0257 Saddle Brook Township - County of Bergen	0257	Saddle Brook	Township
0258 Saddle River Borough - County of Bergen	0258	Saddle River	Borough
0259 South Hackensack Township - County of Bergen	0259	South Hackensacl	Township
0260 Teaneck Township - County of Bergen	0260	Teaneck	Township
0261 Tenafly Borough - County of Bergen	0261	Tenafly	Borough
0262 Teterboro Borough - County of Bergen	0262	Teterboro	Borough
	0263	Upper Saddle Riv	Borough
0264 Waldwick Borough - County of Bergen	0264	Waldwick	Borough
0265 Wallington Borough - County of Bergen	0265	Wallington	Borough

0266 Washington Township - County of Bergen 0266 0267 Westwood Borough - County of Bergen 0267 0268 Woodcliff Lake Borough - County of Bergen 0268 0269 Wood-Ridge Borough - County of Bergen 0269 0270 Wyckoff Township - County of Bergen 0270 0300 Burlington County - County of Burlington 0300 0301 Bass River Township - County of Burlington 0301 0302 Beverly City - County of Burlington 0302 0303 Bordentown City - County of Burlington 0303 0304 Bordentown Township - County of Burlington 0304 0305 Burlington City - County of Burlington 0305 0306 Burlington Township - County of Burlington 0306 0307 Chesterfield Township - County of Burlington 0307 0308 Cinnaminson Township - County of Burlington 0308 0309 Delanco Township - County of Burlington 0309 0310 Delran Township - County of Burlington 0310 0311 Eastampton Township - County of Burlington 0311 0312 Edgewater Park Township - County of Burlington 0312 0313 Evesham Township - County of Burlington 0313 0314 Fieldsboro Borough - County of Burlington 0314 0315 Florence Township - County of Burlington 0315 0316 Hainesport Township - County of Burlington 0316 0317 Lumberton Township - County of Burlington 0317 0318 Mansfield Township - County of Burlington 0318 0319 Maple Shade Township - County of Burlington 0319 0320 Medford Township - County of Burlington 0320 0321 Medford Lakes Borough - County of Burlington 0321 0322 Moorestown Township - County of Burlington 0322 0323 Mount Holly Township - County of Burlington 0323 0324 Mount Laurel Township - County of Burlington 0324 0325 New Hanover Township - County of Burlington 0325 0326 North Hanover Township - County of Burlington 0326 0327 Palmyra Borough - County of Burlington 0327 0328 Pemberton Borough - County of Burlington 0328 0329 Pemberton Township - County of Burlington 0329 0330 Riverside Township - County of Burlington 0330 0331 Riverton Borough - County of Burlington 0331 0332 Shamong Township - County of Burlington 0332 0333 Southampton Township - County of Burlington 0333 0334 Springfield Township - County of Burlington 0334 0335 Tabernacle Township - County of Burlington 0335 0336 Washington Township - County of Burlington 0336 0337 Westampton Township - County of Burlington 0337 0338 Willingboro Township - County of Burlington 0338 0339 Woodland Township - County of Burlington 0339

Washington Township Westwood Borough Woodcliff Lake Borough Wood-Ridge Borough Wyckoff Township Burlington County **Bass River** Township Beverly City Bordentown City Bordentown Township Burlington City Burlington Township Chesterfield Township Cinnaminson Township Delanco Township Delran Township Eastampton Township Edgewater Park Township Evesham Township Fieldsboro Borough Township Florence Hainesport Township Township Lumberton Mansfield Township Township Maple Shade Medford Township Medford Lakes Borough Township Moorestown Township Mount Holly Mount Laurel Township New Hanover Township North Hanover Township Palmyra Borough Pemberton Borough Pemberton Township Township Riverside Borough Riverton Township Shamong Township Southampton Springfield Township Tabernacle Township Washington Township Westampton Township Willingboro Township Woodland Township

0340 Wrightstown Borough - County of Burlington 0400 Camden County - County of Camden 0401 Audubon Borough - County of Camden 0402 Audubon Park Borough - County of Camden 0403 Barrington Borough - County of Camden 0404 Bellmawr Borough - County of Camden 0405 Berlin Borough - County of Camden 0406 Berlin Township - County of Camden 0407 Brooklawn Borough - County of Camden 0408 Camden City - County of Camden 0409 Cherry Hill Township - County of Camden 0410 Chesilhurst Borough - County of Camden 0411 Clementon Borough - County of Camden 0412 Collingswood Borough - County of Camden 0413 Gibbsboro Borough - County of Camden 0414 Gloucester City City - County of Camden 0415 Gloucester Township - County of Camden 0416 Haddon Township - County of Camden 0417 Haddonfield Borough - County of Camden 0418 Haddon Heights Borough - County of Camden 0419 Hi-Nella Borough - County of Camden 0420 Laurel Springs Borough - County of Camden 0421 Lawnside Borough - County of Camden 0422 Lindenwold Borough - County of Camden 0423 Magnolia Borough - County of Camden 0424 Merchantville Borough - County of Camden 0425 Mount Ephraim Borough - County of Camden 0426 Oaklyn Borough - County of Camden 0427 Pennsauken Township - County of Camden 0428 Pine Hill Borough - County of Camden 0429 Pine Valley Borough - County of Camden 0430 Runnemede Borough - County of Camden 0431 Somerdale Borough - County of Camden 0432 Stratford Borough - County of Camden 0433 Tavistock Borough - County of Camden 0434 Voorhees Township - County of Camden 0435 Waterford Township - County of Camden 0436 Winslow Township - County of Camden 0437 Woodlynne Borough - County of Camden 0500 Cape May County - County of Cape May 0501 Avalon Borough - County of Cape May 0502 CAPE MAY City - County of Cape May 0503 Cape May Point Borough - County of Cape May 0504 Dennis Township - County of Cape May 0505 Lower Township - County of Cape May

0340	Wrightstown	Borough
0400	Camden	County
0401	Audubon	Borough
0402	Audubon Park	Borough
0403	Barrington	Borough
0404	Bellmawr	Borough
0405	Berlin	Borough
0406	Berlin	Township
0407	Brooklawn	Borough
0408	Camden	City
0409	Cherry Hill	Township
0410	Chesilhurst	Borough
0411	Clementon	Borough
0412	Collingswood	Borough
0413	Gibbsboro	Borough
0414	Gloucester City	City
0415	Gloucester	Township
0416	Haddon	Township
0417	Haddonfield	Borough
0418	Haddon Heights	Borough
0419	Hi-Nella	Borough
0420	Laurel Springs	Borough
0421	Lawnside	Borough
0422	Lindenwold	Borough
0423	Magnolia	Borough
0424	Merchantville	Borough
0425	Mount Ephraim	Borough
0426	Oaklyn	Borough
0427	Pennsauken	Township
0428	Pine Hill	Borough
0429	Pine Valley	Borough
0430	Runnemede	Borough
0431	Somerdale	Borough
0432	Stratford	Borough
0433	Tavistock	Borough
0434	Voorhees	Township
0435	Waterford	Township
0436	Winslow	Township
0437	Woodlynne	Borough
0500	Cape May	County
0501	Avalon	Borough
0502	CAPE MAY	City
0503	Cape May Point	Borough
0504	Dennis	Township
0505	Lower	Township

0506 Middle Township - County of Cape May 0506 0507 North Wildwood City - County of Cape May 0507 0508 Ocean City City - County of Cape May 0508 0509 Sea Isle City City - County of Cape May 0509 0510 Stone Harbor Borough - County of Cape May 0510 0511 Upper Township - County of Cape May 0511 0512 West Cape May Borough - County of Cape May 0512 0513 West Wildwood Borough - County of Cape May 0513 0514 Wildwood City - County of Cape May 0514 0515 Wildwood Crest Borough - County of Cape May 0515 0516 Woodbine Borough - County of Cape May 0516 0600 Cumberland County - County of Cumberland 0600 0601 Bridgeton City - County of Cumberland 0601 0602 Commercial Township - County of Cumberland 0602 0603 Deerfield Township - County of Cumberland 0603 0604 Downe Township - County of Cumberland 0604 0605 Fairfield Township - County of Cumberland 0605 0606 Greenwich Township - County of Cumberland 0606 0607 Hopewell Township - County of Cumberland 0607 0608 Lawrence Township - County of Cumberland 0608 0609 Maurice River Township - County of Cumberland 0609 0610 Millville City - County of Cumberland 0610 0611 Shiloh Borough - County of Cumberland 0611 0612 Stow Creek Township - County of Cumberland 0612 0613 Upper Deerfield Township - County of Cumberlar 0613 0614 Vineland City - County of Cumberland 0614 0700 Essex County - County of Essex 0700 0701 Belleville Town Township - County of Essex 0701 0702 Bloomfield Town Township - County of Essex 0702 0703 Caldwell Borough Township - County of Essex 0703 0704 Cedar Grove Township - County of Essex 0704 0705 East Orange City - County of Essex 0705 0706 Essex Fells Borough Township - County of Essex 0706 0707 Fairfield Township - County of Essex 0707 0708 Glen Ridge Borough Township - County of Essex 0708 0709 Irvington Town Township - County of Essex 0709 0710 Livingston Township - County of Essex 0710 0711 Maplewood Township - County of Essex 0711 0712 Millburn Township - County of Essex 0712 0713 Montclair Township Township - County of Essex 0713 0714 Newark City - County of Essex 0714 0715 North Caldwell Borough - County of Essex 0715 0716 Nutley Town Township - County of Essex 0716 0717 Orange City - County of Essex 0717 0718 Roseland Borough - County of Essex 0718 Middle Township North Wildwood City Ocean City City Sea Isle City City Stone Harbor Borough Upper Township West Cape May Borough West Wildwood Borough Wildwood City Wildwood Crest Borough Woodbine Borough Cumberland County Bridgeton City Commercial Township Deerfield Township Downe Township Fairfield Township Greenwich Township Hopewell Township Lawrence Township Maurice River Township Millville City Shiloh Borough Township Stow Creek Upper Deerfield Township Vineland City Essex County Belleville Town Township **Bloomfield Town Township** Caldwell Borougl Township Township Cedar Grove East Orange City Essex Fells Borot Township Fairfield Township Glen Ridge Borot Township Irvington Town Township Livingston Township Maplewood Township Millburn Township Montclair Townsl Township Newark City North Caldwell Borough Township Nutley Town Orange City Roseland Borough

0719 South Orange Township Village - County of Essey 0719 0720 Verona Borough Township - County of Essex 0720 0721 West Caldwell Borough Township - County of Es: 0721 0722 West Orange Town Township - County of Essex 0722 0800 Gloucester County - County of Gloucester 0800 0801 Clayton Borough - County of Gloucester 0801 0802 Deptford Township - County of Gloucester 0802 0803 East Greenwich Township - County of Gloucester 0803 0804 Elk Township - County of Gloucester 0804 0805 Franklin Township - County of Gloucester 0805 0806 Glassboro Borough - County of Gloucester 0806 0807 Greenwich Township - County of Gloucester 0807 0808 Harrison Township - County of Gloucester 0808 0809 Logan Township - County of Gloucester 0809 0810 Mantua Township - County of Gloucester 0810 0811 Monroe Township - County of Gloucester 0811 0812 National Park Borough - County of Gloucester 0812 0813 Newfield Borough - County of Gloucester 0813 0814 Paulsboro Borough - County of Gloucester 0814 0815 Pitman Borough - County of Gloucester 0815 0816 South Harrison Township - County of Gloucester 0816 0817 Swedesboro Borough - County of Gloucester 0817 0818 Washington Township - County of Gloucester 0818 0819 Wenonah Borough - County of Gloucester 0819 0820 West Deptford Township - County of Gloucester 0820 0821 Westville Borough - County of Gloucester 0821 0822 Woodbury City - County of Gloucester 0822 0823 Woodbury Heights Borough - County of Gloucest 0823 0824 Woolwich Township - County of Gloucester 0824 0900 Hudson County - County of Hudson 0900 0901 Bayonne City - County of Hudson 0901 0902 East Newark Borough - County of Hudson 0902 0903 Guttenberg Town - County of Hudson 0903 0904 Harrison Town - County of Hudson 0904 0905 Hoboken City - County of Hudson 0905 0906 Jersey City City - County of Hudson 0906 0907 Kearny Town - County of Hudson 0907 0908 North Bergen Township - County of Hudson 0908 0909 Secaucus Town - County of Hudson 0909 0910 Union City City - County of Hudson 0910 0911 Weehawken Township - County of Hudson 0911 0912 West New York Town - County of Hudson 0912 1000 Hunterdon County - County of Hunterdon 1000 1001 Alexandria Township - County of Hunterdon 1001 1002 1002 Bethlehem Township - County of Hunterdon

South Orange Toy Village Verona Borough Township West Caldwell BcTownship West Orange Tow Township Gloucester County Clayton Borough Deptford Township East Greenwich Township Elk Township Franklin Township Glassboro Borough Greenwich Township Harrison Township Township Logan Mantua Township Monroe Township National Park Borough Newfield Borough Paulsboro Borough Pitman Borough South Harrison Township Swedesboro Borough Washington Township Wenonah Borough West Deptford Township Westville Borough Woodbury City Woodbury Height Borough Woolwich Township Hudson County Bayonne City East Newark Borough Guttenberg Town Harrison Town Hoboken City Jersey City City Kearny Town North Bergen Township Secaucus Town Union City City Township Weehawken West New York Town Hunterdon County Township Alexandria Bethlehem Township 1003 Bloomsbury Borough - County of Hunterdon 1004 Califon Borough - County of Hunterdon 1005 Clinton Town - County of Hunterdon 1006 Clinton Township - County of Hunterdon 1007 Delaware Township - County of Hunterdon 1008 East Amwell Township - County of Hunterdon 1009 Flemington Borough - County of Hunterdon 1010 Franklin Township - County of Hunterdon 1011 Frenchtown Borough - County of Hunterdon 1012 Glen Gardner Borough - County of Hunterdon 1013 Hampton Borough - County of Hunterdon 1014 High Bridge Borough - County of Hunterdon 1015 Holland Township - County of Hunterdon 1016 Kingwood Township - County of Hunterdon 1017 Lambertville City - County of Hunterdon 1018 Lebanon Borough - County of Hunterdon 1019 Lebanon Township - County of Hunterdon 1020 Milford Borough - County of Hunterdon 1021 Raritan Township - County of Hunterdon 1022 Readington Township - County of Hunterdon 1023 Stockton Borough - County of Hunterdon 1024 Tewksbury Township - County of Hunterdon 1025 Union Township - County of Hunterdon 1026 West Amwell Township - County of Hunterdon 1100 Mercer County - County of Mercer 1101 East Windsor Township - County of Mercer 1102 Ewing Township - County of Mercer 1103 Hamilton Township - County of Mercer 1104 Hightstown Borough - County of Mercer 1105 Hopewell Borough - County of Mercer 1106 Hopewell Township - County of Mercer 1107 Lawrence Township - County of Mercer 1108 Pennington Borough - County of Mercer 1109 Princeton Borough - County of Mercer 1110 Princeton Township - County of Mercer 1111 Trenton City - County of Mercer 1112 Robbinsville Township - County of Mercer 1113 West Windsor Township - County of Mercer 1114 Princeton - County of Mercer 1200 Middlesex County - County of Middlesex 1201 Carteret Borough - County of Middlesex 1202 Cranbury Township - County of Middlesex 1203 Dunellen Borough - County of Middlesex 1204 East Brunswick Township - County of Middlesex 1 1205 Edison Township - County of Middlesex

		<b>D</b> 1
1003	Bloomsbury	Borough
1004	Califon	Borough
1005	Clinton	Town
1006	Clinton	Township
1007	Delaware	Township
1008	East Amwell	Township
1009	Flemington	Borough
1010	Franklin	Township
1011	Frenchtown	Borough
1012	Glen Gardner	Borough
1013	Hampton	Borough
1014	High Bridge	Borough
1015	Holland	Township
1016	Kingwood	Township
1017	Lambertville	City
1018	Lebanon	Borough
1019	Lebanon	Township
1020	Milford	Borough
1021	Raritan	Township
1022	Readington	Township
1023	Stockton	Borough
1024	Tewksbury	Township
1025	Union	Township
1026	West Amwell	Township
1100	Mercer	County
1101	East Windsor	Township
1102	Ewing	Township
1103	Hamilton	Township
1104	Hightstown	Borough
1105	Hopewell	Borough
1106	Hopewell	Township
1107	Lawrence	Township
1108	Pennington	Borough
1109	Princeton	Borough
1110	Princeton	Township
1111	Trenton	City
1112	Robbinsville	Township
1113	West Windsor	Township
1114	Princeton	Borough
1200	Middlesex	County
1201	Carteret	Borough
1202	Cranbury	Township
1203	Dunellen	Borough
1204	East Brunswick	Township
1205	Edison	Township

1206 Helmetta Borough - County of Middlesex 1206 1207 Highland Park Borough - County of Middlesex 1207 1208 Jamesburg Borough - County of Middlesex 1208 1209 Old Bridge Township - County of Middlesex 1209 1210 Metuchen Borough - County of Middlesex 1210 1211 Middlesex Borough - County of Middlesex 1211 1212 Milltown Borough - County of Middlesex 1212 1213 Monroe Township - County of Middlesex 1213 1214 New Brunswick City - County of Middlesex 1214 1215 North Brunswick Township - County of Middlese: 1215 1216 Perth Amboy City - County of Middlesex 1216 1217 Piscataway Township - County of Middlesex 1217 1218 Plainsboro Township - County of Middlesex 1218 1219 Sayreville Borough - County of Middlesex 1219 1220 South Amboy City - County of Middlesex 1220 1221 South Brunswick Township - County of Middlese: 1221 1222 South Plainfield Borough - County of Middlesex 1222 1223 South River Borough - County of Middlesex 1223 1224 Spotswood Borough - County of Middlesex 1224 1225 Woodbridge Township - County of Middlesex 1225 1300 Monmouth County - County of Monmouth 1300 1301 Allenhurst Borough - County of Monmouth 1301 1302 Allentown Borough - County of Monmouth 1302 1303 Asbury Park City - County of Monmouth 1303 1304 Atlantic Highlands Borough - County of Monmou 1304 1305 Avon-By-The-Sea Borough - County of Monmout 1305 1306 Belmar Borough - County of Monmouth 1306 1307 Bradley Beach Borough - County of Monmouth 1307 1308 Brielle Borough - County of Monmouth 1308 1309 Colts Neck Township - County of Monmouth 1309 1310 Deal Borough - County of Monmouth 1310 1311 Eatontown Borough - County of Monmouth 1311 1312 Englishtown Borough - County of Monmouth 1312 1313 Fair Haven Borough - County of Monmouth 1313 1314 Farmingdale Borough - County of Monmouth 1314 1315 Freehold Borough - County of Monmouth 1315 1316 Freehold Township - County of Monmouth 1316 1317 Highlands Borough - County of Monmouth 1317 1318 Holmdel Township - County of Monmouth 1318 1319 Howell Township - County of Monmouth 1319 1320 Interlaken Borough - County of Monmouth 1320 1321 Keansburg Borough - County of Monmouth 1321 1322 Keyport Borough - County of Monmouth 1322 1323 Little Silver Borough - County of Monmouth 1323 1324 Loch Arbour Village - County of Monmouth 1324

Helmetta Borough Borough **Highland Park** Jamesburg Borough Old Bridge Township Metuchen Borough Middlesex Borough Milltown Borough Monroe Township New Brunswick City North Brunswick Township Perth Amboy City Township Piscataway Plainsboro Township Sayreville Borough South Amboy City South Brunswick Township South Plainfield Borough South River Borough Spotswood Borough Woodbridge Township Monmouth County Allenhurst Borough Allentown Borough Asbury Park City Atlantic Highland Borough Avon-By-The-Se: Borough Belmar Borough **Bradley Beach** Borough Brielle Borough Colts Neck Township Deal Borough Eatontown Borough Englishtown Borough Fair Haven Borough Farmingdale Borough Freehold Borough Freehold Township Borough Highlands Holmdel Township Howell Township Interlaken Borough Keansburg Borough Keyport Borough Little Silver Borough Loch Arbour Village

1325 Long Branch City - County of Monmouth	1325	Long Branch	City
1326 Manalapan Township - County of Monmouth	1326	Manalapan	Township
1327 Manasquan Borough - County of Monmouth	1327	Manasquan	Borough
1328 Marlboro Township - County of Monmouth	1328	Marlboro	Township
1329 Matawan Borough - County of Monmouth	1329	Matawan	Borough
1330 Aberdeen Township - County of Monmouth	1330	Aberdeen	Township
1331 Middletown Township - County of Monmouth	1331	Middletown	Township
1332 Millstone Township - County of Monmouth	1332	Millstone	Township
1333 Monmouth Beach Borough - County of Monmouth	1333	Monmouth Beach	Borough
1334 Neptune Township - County of Monmouth	1334	Neptune	Township
1335 Neptune City Borough - County of Monmouth	1335	Neptune City	Borough
1336 Tinton Falls Borough - County of Monmouth	1336	Tinton Falls	Borough
1337 Ocean Township - County of Monmouth	1337	Ocean	Township
1338 Oceanport Borough - County of Monmouth	1338	Oceanport	Borough
1339 Hazlet Township - County of Monmouth	1339	Hazlet	Township
1340 Red Bank Borough - County of Monmouth	1340	Red Bank	Borough
1341 Roosevelt Borough - County of Monmouth	1341	Roosevelt	Borough
1342 Rumson Borough - County of Monmouth	1342	Rumson	Borough
1343 Sea Bright Borough - County of Monmouth	1343	Sea Bright	Borough
1344 Sea Girt Borough - County of Monmouth	1344	Sea Girt	Borough
1345 Shrewsbury Borough - County of Monmouth	1345	Shrewsbury	Borough
1346 Shrewsbury Township - County of Monmouth	1346	Shrewsbury	Township
1347 Lake Como (South Belmar) Borough - County of l	1347	Lake Como (Sout	Borough
1348 Spring Lake Borough - County of Monmouth	1348	Spring Lake	Borough
1349 Spring Lake Heights Borough - County of Monmo	1349	Spring Lake Heig	Borough
1350 Union Beach Borough - County of Monmouth	1350	Union Beach	Borough
1351 Upper Freehold Township - County of Monmouth	1351	Upper Freehold	Township
1352 Wall Township - County of Monmouth	1352	Wall	Township
1353 West Long Branch Borough - County of Monmout	1353	West Long Branc	Borough
1400 Morris County - County of Morris	1400	Morris	County
1401 Boonton Town - County of Morris	1401	Boonton	Town
1402 Boonton Township - County of Morris	1402	Boonton	Township
1403 Butler Borough - County of Morris	1403	Butler	Borough
1404 Chatham Borough - County of Morris	1404	Chatham	Borough
1405 Chatham Township - County of Morris	1405	Chatham	Township
1406 Chester Borough - County of Morris	1406	Chester	Borough
1407 Chester Township - County of Morris	1407	Chester	Township
1408 Denville Township - County of Morris	1408	Denville	Township
1409 Dover Town - County of Morris	1409	Dover	Town
1410 East Hanover Township - County of Morris	1410	East Hanover	Township
1411 Florham Park Borough - County of Morris	1411	Florham Park	Borough
1412 Hanover Township - County of Morris	1412	Hanover	Township
1413 Harding Twp. Township - County of Morris	1413	Harding Twp.	Township
1414 Jefferson Township - County of Morris	1414	Jefferson	Township
1415 Kinnelon Borough - County of Morris	1415	Kinnelon	Borough

1416 Lincoln Park Borough - County of Morris	1416	Lincolr
1417 Madison Borough - County of Morris	1417	Madiso
1418 Mendham Borough - County of Morris	1418	Mendha
1419 Mendham Township - County of Morris	1419	Mendha
1420 Mine Hill Township - County of Morris	1420	Mine H
1421 Montville Township - County of Morris	1421	Montvi
1422 Morris Township - County of Morris	1422	Morris
1423 Morris Plains Borough - County of Morris	1423	Morris
1424 Morristown Town - County of Morris	1424	Morrist
1425 Mountain Lakes Borough - County of Morris	1425	Mounta
1426 Mount Arlington Borough - County of Morris	1426	Mount
1427 Mount Olive Township - County of Morris	1427	Mount
1428 Netcong Borough - County of Morris	1428	Netcon
1429 Parsippany-Troy Hills Township - County of Mor	1429	Parsipp
1430 Long Hill Township - County of Morris	1430	Long H
1431 Pequannock Township - County of Morris	1431	Pequan
1432 Randolph Township - County of Morris	1432	Randol
1433 Riverdale Borough - County of Morris	1433	Riverda
1434 Rockaway Borough - County of Morris	1434	Rockav
1435 Rockaway Township - County of Morris	1435	Rockav
1436 Roxbury Township - County of Morris	1436	Roxbur
1437 Victory Gardens Borough - County of Morris	1437	Victory
1438 Washington Township - County of Morris	1438	Washin
1439 Wharton Borough - County of Morris	1439	Wharto
1500 Ocean County - County of Ocean	1500	Ocean
1501 Barnegat Light Borough - County of Ocean	1501	Barneg
1502 Bay Head Borough - County of Ocean	1502	Bay He
1503 Beach Haven Borough - County of Ocean	1503	Beach I
1504 Beachwood Borough - County of Ocean	1504	Beachw
1505 Berkeley Township - County of Ocean	1505	Berkele
1506 Brick Township - County of Ocean	1506	Brick
1507 Toms River Township - County of Ocean	1507	Toms F
1508 Eagleswood Township - County of Ocean	1508	Eaglesv
1509 Harvey Cedars Borough - County of Ocean	1509	Harvey
1510 Island Heights Borough - County of Ocean	1510	Island H
1511 Jackson Township - County of Ocean	1511	Jacksor
1512 Lacey Township - County of Ocean	1512	Lacey
1513 Lakehurst Borough - County of Ocean	1513	Lakehu
1514 Lakewood Township - County of Ocean	1514	Lakewo
1515 Lavallette Borough - County of Ocean	1515	Lavalle
1516 Little Egg Harbor Township - County of Ocean	1516	Little E
1517 Long Beach Township - County of Ocean	1517	Long B
1518 Manchester Township - County of Ocean	1518	Manche
1519 Mantoloking Borough - County of Ocean	1519	Mantol
1520 Ocean Township - County of Ocean	1520	Ocean

16	Lincoln Park	Borough
17	Madison	Borough
18	Mendham	Borough
19	Mendham	Township
20	Mine Hill	Township
21	Montville	Township
22	Morris	Township
23	Morris Plains	Borough
24	Morristown	Town
25	Mountain Lakes	Borough
26	Mount Arlington	Borough
27	Mount Olive	Township
28	Netcong	Borough
29	Parsippany-Troy l	Township
30	Long Hill	Township
31	Pequannock	Township
32	Randolph	Township
33	Riverdale	Borough
34	Rockaway	Borough
35	Rockaway	Township
36	Roxbury	Township
37	Victory Gardens	Borough
38	Washington	Township
39	Wharton	Borough
00	Ocean	County
01	Barnegat Light	Borough
02	Bay Head	Borough
03	Beach Haven	Borough
04	Beachwood	Borough
05	Berkeley	Township
06	Brick	Township
07	Toms River	Township
08	Eagleswood	Township
09	Harvey Cedars	Borough
10	Island Heights	Borough
11	Jackson	Township
12	Lacey	Township
13	Lakehurst	Borough
14	Lakewood	Township
15	Lavallette	Borough
16	Little Egg Harbor	Township
17	Long Beach	Township
18	Manchester	Township
19	Mantoloking	Borough
20	Ocean	Township
		-

1521 Ocean Gate Borough - County of Ocean	1521	Ocean Gate	Borough
1522 Pine Beach Borough - County of Ocean	1522	Pine Beach	Borough
1523 Plumsted Township - County of Ocean	1523	Plumsted	Township
1524 Point Pleasant Borough - County of Ocean	1524	Point Pleasant	Borough
1525 Point Pleasant Beach Borough - County of Ocean	1525	Point Pleasant Be	e
1526 Seaside Heights Borough - County of Ocean	1526	Seaside Heights	Borough
1527 Seaside Park Borough - County of Ocean	1520	Seaside Park	Borough
1528 Ship Bottom Borough - County of Ocean	1528	Ship Bottom	Borough
1529 South Toms River Borough - County of Ocean	1520	South Toms Rive	0
1530 Stafford Township - County of Ocean	1529	Stafford	Township
1531 Surf City Borough - County of Ocean	1530	Surf City	Borough
1532 Tuckerton Borough - County of Ocean	1532	Tuckerton	Borough
1533 Barnegat Township - County of Ocean	1532	Barnegat	Township
1600 Passaic County - County of Passaic	1600	Passaic	County
1601 Bloomingdale Borough - County of Passaic	1601	Bloomingdale	Borough
1602 Clifton City - County of Passaic	1602	Clifton	City
1603 Haledon Borough - County of Passaic	1602	Haledon	•
	1603	Hawthorne	Borough
1604 Hawthorne Borough - County of Passaic 1605 Little Falls Township - County of Passaic		Little Falls	Borough
1 V	1605		Township
1606 North Haledon Borough - County of Passaic	1606	North Haledon Passaic	Borough City
1607 Passaic City - County of Passaic	1607		City
1608 Paterson City - County of Passaic	1608	Paterson	City
1609 Pompton Lakes Borough - County of Passaic	1609	Pompton Lakes	Borough
1610 Prospect Park Borough - County of Passaic	1610	Prospect Park	Borough
1611 Ringwood Borough - County of Passaic	1611	Ringwood	Borough
1612 Totowa Borough - County of Passaic	1612	Totowa	Borough
1613 Wanaque Borough - County of Passaic	1613	Wanaque	Borough
1614 Wayne Township - County of Passaic	1614	Wayne	Township
1615 West Milford Township - County of Passaic	1615	West Milford	Township
1616 Woodland Park Borough - County of Passaic	1616	Woodland Park	Borough
1700 Salem County - County of Salem	1700	Salem	County
1701 Alloway Township - County of Salem	1701	Alloway	Township
1702 Elmer Borough - County of Salem	1702	Elmer	Borough
1703 Elsinboro Township - County of Salem	1703	Elsinboro	Township
1704 Lower Alloways Creek Township - County of Sale		Lower Alloways	-
1705 Mannington Township - County of Salem	1705	Mannington	Township
1706 Oldmans Township - County of Salem	1706	Oldmans	Township
1707 Penns Grove Borough - County of Salem	1707	Penns Grove	Borough
1708 Pennsville Township - County of Salem	1708	Pennsville	Township
1709 Pilesgrove Township - County of Salem	1709	Pilesgrove	Township
1710 Pittsgrove Township - County of Salem	1710	Pittsgrove	Township
1711 Quinton Township - County of Salem	1711	Quinton	Township
1712 Salem City - County of Salem	1712	Salem	City
1713 Carneys Point Township - County of Salem	1713	Carneys Point	Township
1714 Upper Pittsgrove Township - County of Salem	1714	Upper Pittsgrove	Township

1715 Woodstown Borough - County of Salem 1 1800 Somerset County - County of Somerset 1 1801 Bedminster Township - County of Somerset 1 1802 Bernards Township - County of Somerset 1 1803 Bernardsville Borough - County of Somerset 1 1804 Bound Brook Borough - County of Somerset 1 1805 Branchburg Township - County of Somerset 1 1806 Bridgewater Township - County of Somerset 1 1807 Far Hills Borough - County of Somerset 1 1808 Franklin Township - County of Somerset 1 1809 Green Brook Township - County of Somerset 1 1810 Hillsborough Township - County of Somerset 1 1811 Manville Borough - County of Somerset 1 1812 Millstone Borough - County of Somerset 1 1813 Montgomery Township - County of Somerset 1 1814 North Plainfield Borough - County of Somerset 1 1815 Peapack Gladstone Borough - County of Somerset 1 1816 Raritan Borough - County of Somerset 1 1817 Rocky Hill Borough - County of Somerset 1 1818 Somerville Borough - County of Somerset 1 1819 South Bound Brook Borough - County of Somerse 1 1820 Warren Township - County of Somerset 1 1821 Watchung Borough - County of Somerset 1 1900 Sussex County - County of Sussex 1 1901 Andover Borough - County of Sussex 1 1902 Andover Township - County of Sussex 1 1903 Branchville Borough - County of Sussex 1 1904 Byram Township - County of Sussex 1 1905 Frankford Township - County of Sussex 1 1906 Franklin Borough - County of Sussex 1 1907 Fredon Township - County of Sussex 1 1908 Green Township - County of Sussex 1 1909 Hamburg Borough - County of Sussex 1 1910 Hampton Township - County of Sussex 1 1911 Hardyston Township - County of Sussex 1 1912 Hopatcong Borough - County of Sussex 1 1913 Lafayette Township - County of Sussex 1 1914 Montague Township - County of Sussex 1 1915 Newton Town - County of Sussex 1 1916 Ogdensburg Borough - County of Sussex 1 1917 Sandyston Township - County of Sussex 1 1918 Sparta Township - County of Sussex 1 1919 Stanhope Borough - County of Sussex 1 1920 Stillwater Township - County of Sussex 1 1921 Sussex Borough - County of Sussex 1

1715	Woodstown	Borough
1800	Somerset	County
1801	Bedminster	Township
1802	Bernards	Township
1803	Bernardsville	Borough
1804	Bound Brook	Borough
1805	Branchburg	Township
1806	Bridgewater	Township
1807	Far Hills	Borough
1808	Franklin	Township
1809	Green Brook	Township
1810	Hillsborough	Township
1811	Manville	Borough
1812	Millstone	Borough
1813	Montgomery	Township
1814	North Plainfield	Borough
1815	Peapack Gladston	Borough
1816	Raritan	Borough
1817	Rocky Hill	Borough
1818	Somerville	Borough
1819	South Bound Bro	Borough
1820	Warren	Township
1821	Watchung	Borough
1900	Sussex	County
1901	Andover	Borough
1902	Andover	Township
1903	Branchville	Borough
1904	Byram	Township
1905	Frankford	Township
1906	Franklin	Borough
1907	Fredon	Township
1908	Green	Township
1909	Hamburg	Borough
1910	Hampton	Township
1911	Hardyston	Township
1912	Hopatcong	Borough
1913	Lafayette	Township
1914	Montague	Township
1915	Newton	Town
1916	Ogdensburg	Borough
1917	Sandyston	Township
1918	Sparta	Township
1919	Stanhope	Borough
1920	Stillwater	Township
1921	Sussex	Borough

1922 Vernon Township - County of Sussex 1923 Walpack Township - County of Sussex 1924 Wantage Township - County of Sussex 2000 Union County - County of Union 2001 Berkeley Heights Township - County of Union 2002 Clark Township - County of Union 2003 Cranford Township - County of Union 2004 Elizabeth City - County of Union 2005 Fanwood Borough - County of Union 2006 Garwood Borough - County of Union 2007 Hillside Township - County of Union 2008 Kenilworth Borough - County of Union 2009 Linden City - County of Union 2010 Mountainside Borough - County of Union 2011 New Providence Borough - County of Union 2012 Plainfield City - County of Union 2013 Rahway City - County of Union 2014 Roselle Borough - County of Union 2015 Roselle Park Borough - County of Union 2016 Scotch Plains Township - County of Union 2017 Springfield Township - County of Union 2018 Summit City - County of Union 2019 Union Township - County of Union 2020 Westfield Township - County of Union 2021 Winfield Township - County of Union 2100 Warren County - County of Warren 2101 Allamuchy Township - County of Warren 2102 Alpha Borough - County of Warren 2103 Belvidere Township - County of Warren 2104 Blairstown Township - County of Warren 2105 Franklin Township - County of Warren 2106 Frelinghuysen Township - County of Warren 2107 Greenwich Township - County of Warren 2108 Hackettstown Town - County of Warren 2109 Hardwick Township - County of Warren 2110 Harmony Township - County of Warren 2111 Hope Township - County of Warren 2112 Independence Township - County of Warren 2113 Knowlton Township - County of Warren 2114 Liberty Township - County of Warren 2115 Lopatcong Township - County of Warren 2116 Mansfield Township - County of Warren 2117 Oxford Township - County of Warren 2119 Phillipsburg Town - County of Warren 2120 Pohatcong Township - County of Warren

1922	Vernon	Township
1923	Walpack	Township
1924	Wantage	Township
2000	Union	County
2001	Berkeley Heights	Township
2002	Clark	Township
2003	Cranford	Township
2004	Elizabeth	City
2005	Fanwood	Borough
2006	Garwood	Borough
2007	Hillside	Township
2008	Kenilworth	Borough
2009	Linden	City
2010	Mountainside	Borough
2011	New Providence	Borough
2012	Plainfield	City
2013	Rahway	City
2014	Roselle	Borough
2015	Roselle Park	Borough
2016	Scotch Plains	Township
2017	Springfield	Township
2018	Summit	City
2019	Union	Township
2020	Westfield	Township
2021	Winfield	Township
2100	Warren	County
2101	Allamuchy	Township
2102	Alpha	Borough
2103	Belvidere	Township
2104	Blairstown	Township
2105	Franklin	Township
2106	Frelinghuysen	Township
2107	Greenwich	Township
2108	Hackettstown	Town
2109	Hardwick	Township
2110	Harmony	Township
2111	Hope	Township
2112	Independence	Township
2113	Knowlton	Township
2114	Liberty	Township
2115	Lopatcong	Township
2116	Mansfield	Township
2117	Oxford	Township
2119	Phillipsburg	Town
2120	Pohatcong	Township

2121 Washington Borough - County of Warren	2121	Washington	Borough
2122 Washington Township - County of Warren	2122	Washington	Township
2123 White Township - County of Warren	2123	White	Township

Atlantic	50,154,580,592	50,072,316,462	45,858,766,356	48,695,221,137	here and in
Atlantic	950,824,348	939,953,100	848,539,841	913,105,763	here une h
Atlantic	16,154,543,008	17,756,290,971	15,016,404,186	16,309,079,388	Type I
Atlantic	4,230,487,885	3,974,124,968	3,655,269,183		Type II
Atlantic	294,696,067	295,763,058	293,136,869	294,531,998	- ) ] •
Atlantic	635,533,070	612,648,886	637,881,853	628,687,936	
Atlantic	45,814,763	63,610,528	55,285,714	54,903,668	
Atlantic	296,742,041	284,215,374	249,769,136	276,908,850	
Atlantic	4,746,028,429	4,442,228,961	4,222,768,635	4,470,342,008	
Atlantic	190,425,828	184,657,466	176,088,859	183,724,051	
Atlantic	188,082,445	189,344,654	179,179,132	185,535,410	
Atlantic	3,604,637,059	3,397,832,383	3,245,965,747	3,416,145,063	
Atlantic	2,589,581,340	2,432,735,441	2,433,324,666	2,485,213,816	
Atlantic	1,522,788,887	1,411,600,333	1,367,021,767	1,433,803,662	
Atlantic	1,198,611,612	1,139,027,746	1,058,617,347	1,132,085,568	
Atlantic	2,191,149,074	2,041,746,416	1,973,007,779	2,068,634,423	
Atlantic	4,015,015,685	3,914,453,684	3,848,256,625	3,925,908,665	
Atlantic	588,667,608	570,689,176	528,255,515	562,537,433	Attached i
Atlantic	1,050,174,524	998,474,154	939,530,001	996,059,560	
Atlantic	1,187,271,106	1,155,207,751	1,040,766,740	1,127,748,532	
Atlantic	143,267,037	139,963,512	134,799,930	139,343,493	
Atlantic	1,410,655,785	1,301,392,736	1,293,690,436	1,335,246,319	
Atlantic	2,739,910,415	2,657,262,963	2,501,087,562	2,632,753,647	
Atlantic	179,672,576	169,092,201	160,118,833	169,627,870	
Bergen	175,246,376,690	169,485,266,482	165,069,528,212	169,933,723,795	
Bergen	1,738,341,030	1,718,398,979	1,664,355,493	1,707,031,834	
Bergen	2,431,489,964	2,281,521,020	2,278,608,298	2,330,539,761	
Bergen	2,889,034,345	2,752,853,164	2,661,249,649	2,767,712,386	
Bergen	849,050,076	803,981,809	765,614,900	806,215,595	
Bergen	2,312,677,012	2,153,807,569	1,985,814,074	2,150,766,218	
Bergen	3,247,584,166	3,056,768,027	2,960,582,945	3,088,311,713	
Bergen	2,147,720,819	2,093,184,451	2,024,873,494	2,088,592,921	
Bergen	2,307,486,462	2,188,980,910	2,073,826,192	2,190,097,855	
Bergen	1,394,421,119	1,347,096,908	1,373,070,970	1,371,529,666	
Bergen	2,124,397,126	2,033,581,554	1,920,383,646	2,026,120,775	
Bergen	2,365,703,750	2,284,163,687	2,143,235,953	2,264,367,797	
Bergen	1,977,693,084	1,982,798,655	1,961,668,902	1,974,053,547	
Bergen	2,833,941,706	2,978,119,885	2,988,060,345	2,933,373,979	
Bergen	1,358,229,922	1,316,332,163	1,272,682,184	1,315,748,090	
Bergen	5,376,876,267	5,039,936,412	4,870,579,531	5,095,797,403	
Bergen	3,326,386,238	3,183,093,721	3,226,192,802	3,245,224,254	
Bergen	5,054,386,352	4,835,451,449	4,506,146,456	4,798,661,419	
Bergen	1,317,277,073	1,154,005,246	1,134,782,335	1,202,021,551	
Bergen	6,409,192,530	6,260,540,522	6,412,108,611	6,360,613,888	
Bergen	4,587,026,974	4,469,166,994	4,336,273,740	4,464,155,903	

Bergen	2,342,970,277	2,198,501,256	2,121,462,005	2,220,977,846
Bergen	2,500,342,689	2,479,627,349	2,462,663,057	2,480,877,698
Bergen	5,902,151,396	5,755,730,405	5,581,625,107	5,746,502,303
Bergen	1,043,670,279	997,198,004	948,701,847	996,523,377
Bergen	1,838,566,333	1,763,106,994	1,705,602,186	1,769,091,838
Bergen	1,044,919,359	1,036,465,322	987,507,635	1,022,964,105
Bergen	1,941,548,742	1,890,172,234	1,835,742,047	1,889,154,341
Bergen	1,327,664,441	1,256,980,325	1,243,478,760	1,276,041,175
Bergen	1,436,429,406	1,385,025,409	1,289,205,362	1,370,220,059
Bergen	1,328,855,438	1,188,443,668	1,319,462,529	1,278,920,545
Bergen	2,194,377,488	2,053,210,598	2,087,389,509	2,111,659,198
Bergen	3,370,992,191	3,186,706,112	2,802,285,760	3,119,994,688
Bergen	6,755,610,305	6,429,433,346	6,213,965,261	6,466,336,304
Bergen	1,398,474,845	1,329,688,285	1,278,852,129	1,335,671,753
Bergen	1,309,827,995	1,253,943,289	1,183,668,599	1,249,146,628
Bergen	2,270,677,114	2,270,132,664	2,316,479,250	2,285,763,009
Bergen	721,414,405	837,607,344	691,465,728	750,162,492
Bergen	1,975,393,378	1,936,345,481	1,811,878,285	1,907,872,381
Bergen	1,623,325,392	1,583,568,830	1,490,580,677	1,565,824,966
Bergen	1,005,203,311	962,004,754	920,215,119	962,474,395
Bergen	1,378,703,469	1,324,942,787	1,269,731,022	1,324,459,093
Bergen	2,561,864,519	2,449,493,457	2,392,441,727	2,467,933,234
Bergen	1,839,976,436	1,775,497,999	1,776,871,774	1,797,448,736
Bergen	1,753,550,249	1,727,790,730	1,687,680,371	1,723,007,117
Bergen	2,505,781,605	2,398,992,458	2,655,510,251	2,520,094,771
Bergen	8,619,936,491	8,446,862,533	8,675,166,811	8,580,655,278
Bergen	1,891,123,599	1,813,358,076	1,767,685,171	1,824,055,615
Bergen	3,662,123,117	3,504,008,659	3,375,297,384	3,513,809,720
Bergen	1,832,260,766	1,813,800,157	1,787,648,050	1,811,236,324
Bergen	1,441,534,892	1,366,640,345	1,368,107,019	1,392,094,085
Bergen	6,477,189,598	6,369,192,186	6,194,601,256	6,346,994,347
Bergen	1,834,422,518	1,775,078,936	1,643,600,207	1,751,033,887
Bergen	2,100,210,107	2,040,726,221	1,985,685,095	2,042,207,141
Bergen	1,046,448,305	951,754,910	896,138,833	964,780,683
Bergen	291,164,101	237,490,937	243,738,836	257,464,625
Bergen	2,852,751,082	2,700,005,696	2,585,299,407	2,712,685,395
Bergen	2,487,801,522	2,407,404,195	2,296,409,362	2,397,205,026
Bergen	2,611,862,457	2,466,878,826	2,404,347,540	2,494,362,941
Bergen	701,401,249	682,225,888	694,109,515	692,578,884
Bergen	5,831,966,363	5,808,757,236	5,525,676,625	5,722,133,408
Bergen	4,150,911,543	4,079,590,488	4,080,668,404	4,103,723,478
Bergen	424,445,367	413,016,762	389,079,936	408,847,355
Bergen	2,945,563,609	2,907,784,605	2,815,336,839	2,889,561,684
Bergen	1,619,970,861	1,564,223,394	1,497,900,808	1,560,698,354
Bergen	1,102,987,117	1,028,680,502	998,427,349	1,043,364,989
	·,·-=,-•·,···	·,,- <b>····</b>	,, 0.0	.,,,

Bergen	1,828,660,651	1,803,305,148	1,739,714,418	1,790,560,072
Bergen	2,044,165,762	2,129,278,176	1,969,075,504	2,047,506,481
Bergen	2,190,570,679	2,080,183,173	2,014,204,124	2,094,985,992
Bergen	1,226,953,634	1,227,057,058	1,175,798,453	1,209,936,382
Bergen	4,608,744,223	4,463,570,150	4,311,234,749	4,461,183,041
Burlington	49,874,275,114	48,256,565,326	46,366,755,348	48,165,865,263
Burlington	189,944,352	188,491,996	181,704,543	186,713,630
Burlington	149,985,344	130,487,960	126,116,598	135,529,967
Burlington	387,990,261	378,032,557	358,329,655	374,784,158
Burlington	1,462,902,214	1,398,299,528	1,302,578,019	1,387,926,587
Burlington	760,258,059	674,347,879	664,326,582	699,644,173
Burlington	2,655,860,328	2,460,899,801	2,247,541,585	2,454,767,238
Burlington	712,043,963	730,848,852	715,854,042	719,582,286
Burlington	1,914,724,966	1,900,408,373	1,748,918,539	1,854,683,959
Burlington	483,977,648	461,234,948	427,451,828	457,554,808
Burlington	1,777,989,999	1,663,025,109	1,587,242,914	1,676,086,007
Burlington	508,499,668	492,585,200	478,910,370	493,331,746
Burlington	618,363,453	586,740,370	574,063,582	593,055,802
Burlington	5,623,746,587	5,470,619,154	5,177,583,894	5,423,983,212
Burlington	54,679,485	57,514,018	53,165,860	55,119,788
Burlington	1,274,047,569	1,241,974,935	1,183,559,470	1,233,193,991
Burlington	865,077,124	817,696,460	782,497,120	821,756,901
Burlington	1,446,979,796	1,537,363,350	1,426,076,263	1,470,139,803
Burlington	1,280,374,246	1,252,665,372	1,201,890,820	1,244,976,813
Burlington	1,657,398,154	1,614,309,370	1,500,340,569	1,590,682,698
Burlington	3,263,899,081	3,184,937,264	3,152,441,500	3,200,425,948
Burlington	482,379,062	478,465,956	465,638,460	475,494,493
Burlington	4,564,886,695	4,404,722,037	4,170,011,831	4,379,873,521
Burlington	653,448,441	618,913,680	603,056,437	625,139,519
Burlington	6,599,063,196	6,450,958,757	6,545,675,608	6,531,899,187
Burlington	94,584,627	93,106,282	71,391,096	86,360,668
Burlington	457,799,019	438,009,994	435,880,491	443,896,501
Burlington	597,409,632	560,281,286	531,072,075	562,920,998
Burlington	120,034,242	120,074,646	112,795,502	117,634,797
Burlington	1,633,454,982	1,568,416,087	1,561,839,463	1,587,903,511
Burlington	512,901,603	497,763,002	461,713,155	490,792,587
Burlington	287,324,524	277,141,768	257,457,013	273,974,435
Burlington	756,921,442	736,087,097	702,083,457	731,697,332
Burlington	1,272,636,106	1,185,755,767	1,108,780,829	1,189,057,567
Burlington	458,365,200	426,494,708	411,092,232	431,984,047
Burlington	790,972,323	758,342,699	719,183,056	756,166,026
Burlington	105,074,206	101,247,345	106,751,630	104,357,727
Burlington	1,160,040,725	1,145,875,282	1,170,658,502	1,158,858,170
Burlington	2,028,552,064	1,950,107,359	1,856,899,696	1,945,186,373
Burlington	158,619,433	160,939,493	145,547,625	155,035,517

Durlington	E1 00E 00E	<b>11 270 505</b>	20 622 427	42 602 772
Burlington Camden	51,065,295	41,379,585 39,608,887,296	38,633,437 37,951,964,600	43,692,772
Camden	40,959,307,670 747,309,860	749,430,431	746,677,227	39,506,719,855 747,805,839
Camden				
Camden	19,566,142 573,921,607	21,282,502 543,456,803	22,140,932 529,565,606	20,996,525 548,981,339
Camden	854,875,986	864,226,801	801,055,431	840,052,739
Camden	779,295,920	795,582,093	761,460,101	
Camden				778,779,371 569,470,385
	587,923,564	566,408,060	554,079,531	
Camden	149,573,228	148,009,792	133,924,028	143,835,683
Camden	1,099,907,278	1,476,975,910	1,645,065,137	1,407,316,108
Camden	9,712,905,198	8,962,628,037	8,263,274,367	8,979,602,534
Camden	87,380,386	88,696,283	89,086,563	88,387,744
Camden	289,650,193	277,326,517	280,632,623	282,536,444
Camden	1,100,590,335	1,094,890,068	1,070,736,007	1,088,738,803
Camden	269,154,341	246,833,780	225,864,161	247,284,094
Camden	679,648,308	609,898,401	538,777,964	609,441,558
Camden	4,607,787,177	4,478,244,107	4,255,304,110	4,447,111,798
Camden	1,406,193,701	1,381,001,315	1,379,650,679	1,388,948,565
Camden	2,275,363,289	2,235,344,205	2,194,388,618	2,235,032,037
Camden	799,308,811	797,774,611	792,176,743	796,420,055
Camden	38,842,659	43,418,346	39,152,786	40,471,264
Camden	144,184,753	139,918,634	126,467,917	136,857,101
Camden	267,865,474	256,344,783	237,833,443	254,014,567
Camden	756,616,624	704,205,505	648,041,985	702,954,705
Camden	295,971,764	290,333,333	266,950,964	284,418,687
Camden	269,177,565	253,156,970	238,955,736	253,763,424
Camden	322,162,752	324,861,414	305,845,314	317,623,160
Camden	297,119,287	288,716,691	277,821,896	287,885,958
Camden	2,661,791,347	2,593,142,570	2,437,901,936	2,564,278,618
Camden	541,143,991	522,644,693	491,705,413	518,498,032
Camden	38,554,485	38,953,454	41,887,018	39,798,319
Camden	579,493,366	551,219,934	525,065,690	551,926,330
Camden	346,978,629	345,905,590	328,892,838	340,592,352
Camden	508,871,772	494,949,948	451,984,335	485,268,685
Camden	16,157,720	16,355,661	16,539,310	16,350,897
Camden	3,810,435,402	3,634,842,072	3,690,839,704	3,712,039,059
Camden	903,210,516	871,310,626	809,755,260	861,425,467
Camden	3,019,785,905	2,812,568,542	2,656,176,915	2,829,510,454
Camden	100,588,335	88,028,814	76,286,312	88,301,154
Cape May	51,682,343,548	49,915,885,615	47,931,467,145	49,843,232,103
Cape May	8,142,225,182	7,769,486,930	7,636,277,291	7,849,329,801
Cape May	2,841,008,019	2,884,549,504	2,797,806,503	2,841,121,342
Cape May	504,018,925	518,958,599	509,421,607	510,799,710
Cape May	966,282,193	920,859,422	877,443,677	921,528,431
Cape May	4,214,074,608	4,011,620,212	3,778,402,661	4,001,365,827
Cape may	·,_ · +,000	1,011,020,212	0,170,402,001	1,001,000,027

Cape May	3,031,918,053	2,947,298,962	2,815,884,234	2,931,700,416
Cape May	2,992,667,720	2,822,963,582	2,736,443,756	2,850,691,686
Cape May	12,759,535,949	12,232,944,492	11,632,097,514	12,208,192,652
Cape May	4,645,341,356	4,470,495,398	4,350,812,506	4,488,883,087
Cape May	4,487,670,151	4,437,543,796	4,195,143,317	4,373,452,421
Cape May	2,177,555,793	2,135,435,468	2,020,969,201	2,111,320,154
Cape May	488,320,133	491,542,343	454,195,964	478,019,480
Cape May	274,022,907	253,995,325	240,818,036	256,278,756
Cape May	1,691,688,417	1,591,395,846	1,497,672,651	1,593,585,638
Cape May	2,287,023,776	2,250,148,022	2,200,260,567	2,245,810,788
Cape May	178,990,366	176,647,714	187,817,660	181,151,913
Cumberland	8,987,154,105	9,145,040,450	9,086,118,667	9,072,771,074
Cumberland	516,702,313	525,739,284	511,103,855	517,848,484
Cumberland	276,149,560	257,604,866	249,822,563	261,192,330
Cumberland	219,563,258	212,486,010	209,023,941	213,691,070
Cumberland	167,790,308	156,324,635	165,982,404	163,365,782
Cumberland	300,882,198	324,519,379	314,945,724	313,449,100
Cumberland	68,208,469	85,295,279	78,684,538	77,396,095
Cumberland	350,418,446	339,571,799	326,182,495	338,724,247
Cumberland	238,196,261	237,410,274	235,507,597	237,038,044
Cumberland	324,687,540	339,144,649	320,563,941	328,132,043
Cumberland	1,836,139,988	1,809,653,457	1,772,468,093	1,806,087,179
Cumberland	31,844,109	28,750,280	36,078,554	32,224,314
Cumberland	116,599,766	111,970,255	119,670,370	116,080,130
Cumberland	670,041,933	623,913,300	614,177,040	636,044,091
Cumberland	3,869,929,956	4,092,656,983	4,131,907,552	4,031,498,164
Essex	90,359,675,287	87,898,712,411	84,029,050,831	87,429,146,176
Essex	3,457,332,879	3,038,974,177	2,948,016,643	3,148,107,900
Essex	4,875,860,213	4,546,418,121	4,328,358,020	4,583,545,451
Essex	1,108,233,634	1,074,433,271	1,024,407,637	1,069,024,847
Essex	2,415,709,360	2,333,760,267	2,230,186,351	2,326,551,993
Essex	3,443,870,718	3,608,835,303	3,447,806,728	3,500,170,916
Essex	804,508,752	762,281,420	746,301,575	771,030,582
Essex	2,983,120,500	2,918,099,943	2,778,312,682	2,893,177,708
Essex	1,498,659,014	1,460,812,397	1,462,603,237	1,474,024,883
Essex	3,140,889,235	2,885,478,700	2,776,764,427	2,934,377,454
Essex	7,860,738,785	7,642,354,921	7,408,308,214	7,637,133,973
Essex	3,673,260,362	3,601,182,208	3,387,726,084	3,554,056,218
Essex	8,816,586,125	8,703,807,504	8,542,050,000	8,687,481,210
Essex	7,065,577,462	6,839,462,698	6,588,546,577	6,831,195,579
Essex	15,937,429,699	15,828,976,187	14,651,781,530	15,472,729,139
Essex	1,766,740,944	1,675,163,999	1,597,016,856	1,679,640,600
Essex	4,109,699,890	3,960,830,896	3,820,381,816	3,963,637,534
Essex	1,729,901,099	1,508,988,099	1,460,304,183	1,566,397,794
Essex	1,806,161,208	1,965,922,916	1,807,554,766	1,859,879,630

Essex	2,770,776,784	2,656,178,538	2,524,436,227	2,650,463,850
Essex	2,394,318,460	2,303,585,208	2,204,970,708	2,300,958,125
Essex	2,391,622,610	2,339,319,044	2,337,535,549	2,356,159,068
Essex	6,308,677,554	6,243,846,594	5,955,681,021	6,169,401,723
Gloucester	28,407,703,207	27,481,846,294	26,462,362,055	27,450,637,185
Gloucester	518,493,527	509,796,816	486,264,726	504,851,690
Gloucester	3,188,925,849	3,009,387,791	3,018,457,677	3,072,257,106
Gloucester	1,103,083,630	1,107,958,613	1,076,907,617	1,095,983,287
Gloucester	384,813,438	377,813,761	369,557,363	377,394,854
Gloucester	1,459,886,816	1,376,730,077	1,308,162,167	1,381,593,020
Gloucester	1,218,956,435	1,200,163,561	1,173,287,274	1,197,469,090
Gloucester	990,860,768	1,051,468,900	955,886,908	999,405,525
Gloucester	1,434,559,291	1,397,619,108	1,362,722,313	1,398,300,237
Gloucester	1,137,826,734	1,135,404,149	1,167,894,658	1,147,041,847
Gloucester	1,508,308,873	1,452,400,755	1,393,176,185	1,451,295,271
Gloucester	2,886,710,731	2,764,959,461	2,647,803,696	2,766,491,296
Gloucester	180,306,369	182,964,828	174,701,506	179,324,234
Gloucester	133,866,286	132,712,618	125,297,084	130,625,329
Gloucester	467,858,096	448,071,756	440,310,345	452,080,066
Gloucester	741,086,040	712,117,368	667,854,122	707,019,177
Gloucester	379,807,291	366,636,231	364,914,160	370,452,561
Gloucester	185,677,817	190,840,347	187,526,285	188,014,816
Gloucester	5,166,945,462	4,837,141,290	4,534,538,107	4,846,208,286
Gloucester	276,018,243	258,122,406	244,804,039	259,648,229
Gloucester	2,605,458,234	2,670,603,875	2,500,980,518	2,592,347,542
Gloucester	287,203,819	260,111,291	247,583,152	264,966,087
Gloucester	678,817,124	625,491,803	662,766,551	655,691,826
Gloucester	302,921,735	275,520,492	271,493,849	283,312,025
Gloucester	1,169,310,599	1,137,808,997	1,079,471,753	1,128,863,783
Hudson	61,277,951,527	57,358,268,809	55,240,401,037	57,958,873,791
Hudson	5,789,043,010	5,543,243,285	5,204,807,705	5,512,364,667
Hudson	143,572,311	119,259,505	133,863,144	132,231,653
Hudson	1,015,770,475	932,423,269	901,251,660	949,815,135
Hudson	1,183,482,158	1,121,230,679	1,051,799,115	1,118,837,317
Hudson	10,243,080,661	9,703,632,086	9,597,139,703	9,847,950,817
Hudson	19,960,022,650	18,609,326,329	17,684,411,855	18,751,253,611
Hudson	3,641,977,755	3,389,278,275	3,202,653,160	3,411,303,063
Hudson	5,463,677,713	4,959,112,789	4,726,725,770	5,049,838,757
Hudson	5,320,037,039	4,845,036,309	4,856,398,754	5,007,157,367
Hudson	3,457,231,116	3,311,530,199	3,071,703,618	3,280,154,978
Hudson	2,284,138,019	2,363,177,498	2,530,142,098	2,392,485,872
Hudson	2,775,918,620	2,461,018,586	2,279,504,455	2,505,480,554
Hunterdon	23,093,137,691	22,140,517,232	21,289,178,121	22,174,277,681
Hunterdon	847,471,740	809,136,045	784,027,839	813,545,208
Hunterdon	628,977,158	599,056,390	561,571,824	596,535,124

Hunterdon	115,876,169	110,212,097	100,787,401	108,958,556
Hunterdon	152,563,051	147,337,466	138,511,820	146,137,446
Hunterdon	402,800,654	401,471,596	380,390,739	394,887,663
Hunterdon	2,446,419,074	2,347,777,638	2,237,793,709	2,343,996,807
Hunterdon	980,015,262	955,448,166	893,154,372	942,872,600
Hunterdon	806,446,766	781,988,223	753,265,074	780,566,688
Hunterdon	517,404,910	469,373,450	460,788,760	482,522,373
Hunterdon	580,545,191	591,184,019	553,557,349	575,095,520
Hunterdon	172,023,541	165,704,994	159,119,951	165,616,162
Hunterdon	181,875,426	171,584,379	162,587,674	172,015,826
Hunterdon	135,988,956	131,047,757	126,272,548	131,103,087
Hunterdon	407,523,074	388,230,904	364,226,693	386,660,224
Hunterdon	783,585,649	747,142,079	692,470,226	741,065,985
Hunterdon	656,641,104	639,548,292	625,743,945	640,644,447
Hunterdon	750,346,362	731,517,308	736,775,735	739,546,468
Hunterdon	304,927,450	289,659,285	274,975,657	289,854,131
Hunterdon	975,915,814	937,300,121	898,738,044	937,317,993
Hunterdon	145,824,267	128,284,539	118,011,330	130,706,712
Hunterdon	4,188,046,269	4,117,758,113	3,993,086,787	4,099,630,390
Hunterdon	3,602,578,342	3,266,342,805	3,204,707,188	3,357,876,112
Hunterdon	94,515,411	92,787,094	93,817,364	93,706,623
Hunterdon	1,772,208,954	1,733,287,416	1,658,565,319	1,721,353,896
Hunterdon	886,867,803	841,915,490	815,109,831	847,964,375
Hunterdon	555,749,294	545,421,566	501,120,942	534,097,267
Mercer	45,983,174,631	44,311,484,125	42,172,243,551	44,155,634,102
Mercer	3,101,746,635	2,996,308,892	2,802,796,844	2,966,950,790
Mercer	3,246,797,343	3,048,106,768	2,917,413,185	3,070,772,432
Mercer	9,803,644,360	9,094,338,898	8,252,432,323	9,050,138,527
Mercer	481,939,062	463,774,978	445,812,354	463,842,131
Mercer	321,204,482	329,270,252	315,076,825	321,850,520
Mercer	4,204,752,790	4,108,070,332	3,961,419,128	4,091,414,083
Mercer	5,120,673,114	5,208,944,797	4,953,965,051	5,094,527,654
Mercer	501,439,010	491,076,649	485,450,025	492,655,228
Mercer	2,460,516,064	2,392,675,953	2,377,043,642	2,410,078,553
Mercer	4,932,945,673	4,822,785,268	4,806,670,653	4,854,133,865
Mercer	3,000,557,732	2,725,563,047	2,493,212,666	2,739,777,815
Mercer	2,566,129,637	2,439,581,232	2,347,979,311	2,451,230,060
Mercer	6,240,828,729	6,190,987,059	6,032,183,885	6,154,666,558
Mercer	7,393,461,737	7,215,461,221	7,164,501,954	7,257,808,304
Middlesex	106,165,954,106	102,315,132,475	97,893,822,840	102,124,969,807
Middlesex	2,608,561,296	2,304,122,147	3,109,335,538	2,674,006,327
Middlesex	1,715,272,515	1,660,049,751	1,888,860,750	1,754,727,672
Middlesex	633,875,770	594,712,959	562,662,963	597,083,897
Middlesex	7,999,207,870	7,641,016,362	7,316,451,307	7,652,225,180
Middlesex	15,721,206,852	14,846,868,366	14,066,832,335	14,878,302,518

Middlesex	245,357,299	237,253,437	215,722,688	232,777,808
Middlesex	1,434,157,231	1,353,042,225	1,360,075,443	1,382,424,966
Middlesex	520,533,728	497,542,582	454,991,568	491,022,626
Middlesex	7,519,818,363	7,330,596,249	6,904,115,197	7,251,509,936
Middlesex	2,277,210,934	2,206,352,327	2,150,071,239	2,211,211,500
Middlesex	1,650,272,848	1,573,528,576	1,447,077,080	1,556,959,501
Middlesex	982,388,085	935,861,956	912,427,223	943,559,088
Middlesex	7,076,277,013	7,126,537,940	6,628,071,416	6,943,628,790
Middlesex	3,237,152,881	3,137,079,188	3,052,038,124	3,142,090,064
Middlesex	4,803,919,361	4,782,985,575	4,358,793,800	4,648,566,245
Middlesex	3,720,565,150	3,724,001,924	3,244,494,494	3,563,020,523
Middlesex	6,605,442,925	6,150,730,014	6,153,785,793	6,303,319,577
Middlesex	3,829,457,040	3,867,464,009	3,891,862,424	3,862,927,824
Middlesex	5,187,553,385	4,988,091,866	4,697,310,309	4,957,651,853
Middlesex	970,434,129	927,008,744	877,415,674	924,952,849
Middlesex	8,544,055,666	8,323,648,898	7,673,986,400	8,180,563,655
Middlesex	4,063,693,558	3,930,739,384	3,665,687,613	3,886,706,852
Middlesex	1,562,365,907	1,441,461,958	1,349,175,056	1,451,000,974
Middlesex	882,384,304	833,194,357	775,028,317	830,202,326
Middlesex	12,374,789,996	11,901,241,681	11,137,550,089	11,804,527,255
Monmouth	120,996,914,009	116,703,536,625	112,323,728,545	116,674,726,393
Monmouth	664,535,965	599,588,048	517,153,915	593,759,309
Monmouth	210,031,037	200,557,578	194,314,574	201,634,396
Monmouth	1,432,138,012	1,297,080,417	1,195,078,535	1,308,098,988
Monmouth	803,716,789	786,976,309	748,685,620	779,792,906
Monmouth	1,002,474,972	1,002,935,316	988,513,541	997,974,610
Monmouth	1,733,274,072	1,663,508,783	1,601,087,172	1,665,956,676
Monmouth	1,163,201,544	1,138,837,237	1,127,748,855	1,143,262,545
Monmouth	1,567,605,886	1,503,192,017	1,478,383,184	1,516,393,696
Monmouth	3,198,667,662	3,113,644,130	3,119,075,216	3,143,795,669
Monmouth	2,913,297,005	2,647,574,231	2,266,034,230	2,608,968,489
Monmouth	2,389,239,716	2,152,904,339	2,108,953,082	2,217,032,379
Monmouth	238,092,995	235,241,820	231,103,589	234,812,801
Monmouth	1,539,598,213	1,504,719,294	1,461,780,963	1,502,032,823
Monmouth	144,625,262	147,023,360	142,560,481	144,736,368
Monmouth	1,194,849,044	1,129,298,626	1,025,327,919	1,116,491,863
Monmouth	6,378,382,794	6,156,136,446	5,873,438,863	6,135,986,034
Monmouth	734,123,900	686,771,370	642,377,888	687,757,719
Monmouth	4,281,291,602	4,174,761,822	4,101,618,128	4,185,890,517
Monmouth	6,749,222,018	6,498,310,177	6,188,485,176	6,478,672,457
Monmouth	285,928,735	273,351,107	246,610,459	268,630,100
Monmouth	681,658,804	639,228,484	582,947,808	634,611,699
Monmouth	735,963,325	694,757,284	670,708,760	700,476,456
Monmouth	1,618,765,226	1,614,691,473	1,594,605,273	1,609,353,991
Monmouth	195,848,915	181,159,825	181,507,266	186,172,002
	,,- <del>-</del>	, ,	,,	, ,

Monmouth	4,879,222,659	4,719,593,448	4,536,836,755	4,711,884,287
Monmouth	6,272,438,020	6,162,301,136	5,978,278,610	6,137,672,589
Monmouth	2,169,860,125	2,049,523,889	2,019,988,175	2,079,790,730
Monmouth	7,472,289,477	7,257,052,992	7,076,099,374	7,268,480,614
Monmouth	1,026,669,088	1,004,284,433	973,047,428	1,001,333,650
Monmouth	2,147,847,508	2,157,040,058	2,107,612,532	2,137,500,033
Monmouth	11,365,037,892	10,814,353,250	10,397,666,174	10,859,019,105
Monmouth	1,957,885,410	1,902,994,721	1,771,986,583	1,877,622,238
Monmouth	1,368,246,196	1,336,393,160	1,295,978,507	1,333,539,288
Monmouth	3,789,039,812	3,650,778,786	3,591,513,971	3,677,110,856
Monmouth	539,064,617	528,435,760	497,059,174	521,519,850
Monmouth	3,214,250,429	3,016,250,815	2,849,101,665	3,026,534,303
Monmouth	5,113,211,543	4,799,011,729	4,561,963,982	4,824,729,085
Monmouth	1,211,237,129	1,193,991,681	1,169,418,830	1,191,549,213
Monmouth	2,513,583,580	2,437,643,844	2,317,300,727	2,422,842,717
Monmouth	2,213,778,758	2,124,880,286	2,002,801,281	2,113,820,108
Monmouth	94,029,385	88,548,537	84,797,364	89,125,095
Monmouth	3,491,528,013	3,440,384,284	3,381,905,127	3,437,939,141
Monmouth	763,698,534	765,974,332	731,921,860	753,864,909
Monmouth	1,938,959,556	1,959,184,562	2,009,325,030	1,969,156,383
Monmouth	1,138,148,582	1,057,566,381	998,073,128	1,064,596,030
Monmouth	69,465,875	68,058,708	60,522,014	66,015,532
Monmouth	385,249,092	381,353,508	382,179,125	382,927,242
Monmouth	3,339,471,953	3,403,557,038	3,363,583,168	3,368,870,720
Monmouth	1,157,428,159	1,109,787,099	1,073,571,654	1,113,595,637
Monmouth	640,871,672	609,328,399	577,698,819	609,299,630
Monmouth	1,292,455,801	1,252,370,691	1,228,241,311	1,257,689,268
Monmouth	6,247,611,102	6,136,398,565	5,711,191,343	6,031,733,670
Monmouth	1,327,800,549	1,234,245,040	1,285,964,337	1,282,669,975
Morris	97,902,386,347	94,977,748,241	90,757,382,714	94,545,839,101
Morris	1,219,046,981	1,152,784,980	1,101,662,889	1,157,831,617
Morris	1,016,294,563	984,072,594	948,640,126	983,002,428
Morris	1,015,514,810	978,268,457	985,800,683	993,194,650
Morris	2,271,795,925	2,329,736,842	2,291,628,415	2,297,720,394
Morris	3,193,385,088	3,185,247,249	3,213,107,447	3,197,246,595
Morris	437,444,244	414,926,153	402,051,522	418,140,640
Morris	2,064,802,264	2,004,946,501	1,924,238,145	1,997,995,637
Morris	3,391,997,625	3,350,706,876	3,248,556,460	3,330,420,320
Morris	1,515,002,067	1,480,450,083	1,338,507,444	1,444,653,198
Morris	3,811,144,312	3,678,273,375	3,409,541,611	3,632,986,433
Morris	3,360,587,791	3,322,139,778	3,008,474,468	3,230,400,679
Morris	4,084,840,255	3,862,365,559	3,811,798,354	3,919,668,056
Morris	2,648,422,662	2,551,868,766	2,370,049,386	2,523,446,938
Morris	2,970,326,691	2,872,238,471	2,706,933,909	2,849,833,024
Morris	2,312,702,820	2,212,699,485	2,117,422,678	2,214,274,994

Morris	1,550,707,799	1,475,877,565	1,404,074,018	1,476,886,461
Morris	3,583,175,805	3,523,037,774	3,536,091,297	3,547,434,959
Morris	1,409,626,853	1,375,002,453	1,356,678,440	1,380,435,915
Morris	2,079,307,879	2,007,951,409	1,953,473,368	2,013,577,552
Morris	494,424,391	458,539,338	442,335,386	465,099,705
Morris	5,163,530,999	5,028,168,356	4,849,427,927	5,013,709,094
Morris	5,596,536,108	5,497,815,421	5,290,110,602	5,461,487,377
Morris	1,572,942,312	1,560,048,741	1,500,052,784	1,544,347,946
Morris	2,952,366,406	2,752,654,090	2,590,224,343	2,765,081,613
Morris	1,352,726,605	1,287,989,930	1,294,051,900	1,311,589,478
Morris	838,688,370	801,124,251	757,281,828	799,031,483
Morris	3,529,825,576	3,305,375,523	3,191,541,347	3,342,247,482
Morris	316,244,085	298,395,975	274,034,730	296,224,930
Morris	9,332,851,651	9,082,278,672	8,467,896,741	8,961,009,021
Morris	1,782,206,920	1,703,402,513	1,631,561,132	1,705,723,522
Morris	2,746,144,458	2,742,733,470	2,471,648,455	2,653,508,794
Morris	4,576,370,690	4,430,649,947	4,269,952,416	4,425,657,684
Morris	872,810,055	841,784,410	862,914,268	859,169,578
Morris	916,030,457	890,725,222	842,755,326	883,170,335
Morris	4,294,685,693	4,179,191,955	3,923,887,896	4,132,588,515
Morris	3,616,447,018	3,485,397,700	3,281,216,319	3,461,020,346
Morris	83,524,259	77,752,222	79,007,755	80,094,745
Morris	3,137,354,206	3,044,913,302	2,888,034,847	3,023,434,118
Morris	790,549,654	746,212,833	720,716,052	752,492,846
Ocean	104,086,561,025	100,775,907,041	96,743,608,618	100,535,358,895
Ocean	1,095,642,386	1,095,328,135	1,038,826,675	1,076,599,065
Ocean	1,629,395,060	1,576,258,071	1,563,522,179	1,589,725,103
Ocean	2,040,693,673	1,998,390,615	1,955,514,512	1,998,199,600
Ocean	1,007,779,787	967,244,757	923,107,535	966,044,026
Ocean	5,891,333,257	5,578,068,902	5,268,660,581	5,579,354,247
Ocean	12,012,545,082	11,858,371,796	11,260,023,100	11,710,313,326
Ocean	16,931,985,210	16,524,314,155	16,027,807,876	16,494,702,414
Ocean	263,393,680	271,664,336	257,085,352	264,047,789
Ocean	1,343,881,145	1,299,278,595	1,267,095,609	1,303,418,450
Ocean	418,184,136	392,819,317	354,271,485	388,424,979
Ocean	6,913,834,225	6,800,491,534	6,676,536,785	6,796,954,181
Ocean	4,238,651,174	4,080,471,728	3,975,175,523	4,098,099,475
Ocean	189,884,089	179,954,964	199,322,471	189,720,508
Ocean	7,964,845,293	7,587,789,712	7,319,693,042	7,624,109,349
Ocean	2,296,925,817	2,252,360,150	2,168,903,562	2,239,396,510
Ocean	2,869,781,309	2,749,710,076	2,540,391,000	2,719,960,795
Ocean	8,619,632,147	8,454,798,316	8,241,469,897	8,438,633,453
Ocean	4,290,486,159	4,053,837,856	3,712,186,468	4,018,836,828
Ocean	1,688,234,233	1,623,390,584	1,591,669,759	1,634,431,525
Ocean	1,438,990,959	1,399,393,332	1,353,418,453	1,397,267,581

Ocean	282,107,687	260,722,537	250,220,481	264,350,235
Ocean	320,743,070	307,988,993	282,554,264	303,762,109
Ocean	962,672,851	909,465,535	874,280,316	915,472,901
Ocean	3,675,284,299	3,509,090,881	3,306,517,631	3,496,964,270
Ocean	2,363,240,601	2,301,440,873	2,207,392,122	2,290,691,199
Ocean	833,266,564	770,748,017	719,003,924	774,339,502
Ocean	1,286,650,825	1,259,339,047	1,233,030,988	1,259,673,620
Ocean	1,319,405,788	1,296,484,831	1,261,764,752	1,292,551,790
Ocean	278,996,543	261,541,072	232,484,264	257,673,960
Ocean	4,837,548,240	4,557,956,989	4,219,597,685	4,538,367,638
Ocean	1,735,404,299	1,673,345,328	1,646,780,188	1,685,176,605
Ocean	515,082,406	491,734,714	451,752,661	486,189,927
Ocean	2,530,059,031	2,432,111,293	2,363,547,478	2,441,905,934
Passaic	53,223,559,860	50,206,068,290	47,333,533,723	50,254,387,291
Passaic	939,248,467	897,229,970	820,438,693	885,639,043
Passaic	10,228,411,175	9,679,380,648	9,275,997,716	9,727,929,846
Passaic	649,816,801	617,316,105	582,138,953	616,423,953
Passaic	2,776,120,144	2,495,877,654	2,356,796,204	2,542,931,334
Passaic	1,895,111,331	1,900,318,223	1,767,670,743	1,854,366,766
Passaic	1,412,594,941	1,386,183,757	1,329,701,845	1,376,160,181
Passaic	3,472,561,809	3,281,316,060	3,201,117,014	3,318,331,628
Passaic	8,473,651,823	7,638,276,081	7,132,711,457	7,748,213,120
Passaic	1,384,827,155	1,260,942,073	1,172,870,829	1,272,880,019
Passaic	347,986,683	311,882,115	254,189,218	304,686,005
Passaic	1,790,549,077	1,734,741,041	1,667,728,602	1,731,006,240
Passaic	2,502,157,619	2,350,057,363	2,144,249,932	2,332,154,971
Passaic	1,349,293,848	1,331,630,538	1,295,164,931	1,325,363,106
Passaic	10,703,855,758	10,266,928,042	9,548,405,149	10,173,062,983
Passaic	3,439,139,604	3,299,804,300	3,094,555,172	3,277,833,025
Passaic	1,858,233,625	1,754,184,320	1,689,797,265	1,767,405,070
Salem	5,609,837,402	5,476,729,445	5,332,488,234	5,473,018,360
Salem	308,507,659	290,790,698	279,692,679	292,997,012
Salem	111,233,828	108,881,136	98,661,957	106,258,974
Salem	113,584,154	113,841,728	115,548,344	114,324,742
Salem	294,813,311	273,280,578	262,218,964	276,770,951
Salem	219,648,378	219,482,888	212,983,607	217,371,624
Salem	219,608,601	208,039,035	233,089,579	220,245,738
Salem	180,134,259	175,671,161	171,651,901	175,819,107
Salem	1,255,357,831	1,229,791,707	1,183,201,876	1,222,783,805
Salem	490,223,519	472,756,243	452,121,630	471,700,464
Salem	669,927,164	653,665,372	638,251,898	653,948,145
Salem	210,381,592	201,915,377	187,302,617	199,866,529
Salem	232,633,062	215,879,661	217,701,080	222,071,268
Salem	681,002,744	692,385,109	691,118,170	688,168,674
Salem	325,816,120	328,838,530	307,315,104	320,656,585

Salem	296,965,180	291,510,222	281,628,828	290,034,743
Somerset	61,016,907,601	59,687,339,314	57,957,511,697	59,553,919,537
Somerset	2,679,263,058	2,572,613,896	2,519,188,692	2,590,355,215
Somerset	7,009,122,445	6,863,212,979	6,745,571,062	6,872,635,495
Somerset	2,549,201,551	2,453,917,813	2,417,122,159	2,473,413,841
Somerset	874,989,180	812,466,557	796,674,780	828,043,506
Somerset	3,153,621,611	3,058,366,753	2,881,529,436	3,031,172,600
Somerset	9,602,149,823	9,409,750,447	8,956,390,052	9,322,763,441
Somerset	465,184,185	469,833,326	448,522,813	461,180,108
Somerset	9,505,301,301	9,480,633,337	8,894,555,252	9,293,496,630
Somerset	1,488,986,744	1,494,120,147	1,476,646,423	1,486,584,438
Somerset	6,063,452,083	5,962,419,258	6,005,235,562	6,010,368,968
Somerset	1,093,588,975	1,097,958,254	970,858,963	1,054,135,397
Somerset	55,367,010	56,827,227	56,342,209	56,178,815
Somerset	4,667,819,337	4,529,272,030	4,601,611,778	4,599,567,715
Somerset	1,776,852,786	1,732,365,400	1,593,806,498	1,701,008,228
Somerset	811,128,663	744,890,344	734,467,849	763,495,619
Somerset	1,280,034,727	1,229,083,423	1,365,263,592	1,291,460,581
Somerset	127,970,982	130,550,394	125,933,840	128,151,739
Somerset	1,379,253,270	1,288,865,234	1,228,437,262	1,298,851,922
Somerset	340,921,552	326,414,127	304,093,582	323,809,754
Somerset	4,342,025,405	4,247,370,247	4,206,615,789	4,265,337,147
Somerset	1,750,672,913	1,726,408,121	1,628,644,104	1,701,908,379
Sussex	20,062,637,842	19,152,410,608	18,015,335,533	19,076,794,661
Sussex	75,982,609	76,521,906	76,351,864	76,285,460
Sussex	841,646,544	788,880,624	722,388,262	784,305,143
Sussex	143,767,491	148,918,668	146,080,037	146,255,399
Sussex	1,134,429,670	1,108,154,024	1,014,261,495	1,085,615,063
Sussex	881,298,050	866,112,430	848,406,708	865,272,396
Sussex	510,552,913	498,604,818	447,232,706	485,463,479
Sussex	495,647,540	490,839,600	478,071,023	488,186,054
Sussex	542,137,870	508,161,403	468,610,051	506,303,108
Sussex	337,769,262	308,535,799	289,294,369	311,866,477
Sussex	744,735,755	689,903,894	646,599,173	693,746,274
Sussex	1,230,529,867	1,204,935,842	1,179,466,338	1,204,977,349
Sussex	1,853,098,389	1,783,788,303	1,692,743,853	1,776,543,515
Sussex	466,410,836	415,683,128	371,765,100	417,953,021
Sussex	411,151,263	374,944,507	348,744,070	378,279,947
Sussex	764,856,376	722,107,057	672,911,722	719,958,385
Sussex	240,810,426	230,383,652	214,882,626	228,692,235
Sussex	272,323,359	272,536,080	240,435,166	261,764,868
Sussex	3,603,730,163	3,437,702,372	3,311,575,689	3,451,002,741
Sussex	385,350,968	376,249,812	350,357,275	370,652,685
Sussex	553,030,357	527,527,050	469,760,181	516,772,529
Sussex	139,849,636	142,350,154	132,839,615	138,346,468

Sussex	3,060,004,787	2,854,045,358	2,674,180,404	2,862,743,516
Sussex	2,443,618	2,443,618	2,448,813	2,445,350
Sussex	1,371,080,093	1,323,080,509	1,215,928,993	1,303,363,198
Union	70,766,864,441	68,483,602,983	65,685,566,064	68,312,011,163
Union	3,518,096,488	3,268,269,868	3,186,624,789	3,324,330,382
Union	2,526,001,040	2,527,841,831	2,410,526,124	2,488,122,998
Union	4,128,316,000	4,077,273,449	3,961,043,742	4,055,544,397
Union	7,668,946,610	7,027,656,366	6,735,524,345	7,144,042,440
Union	1,152,934,542	1,139,387,531	1,099,514,685	1,130,612,253
Union	675,594,741	672,118,971	650,255,444	665,989,719
Union	1,970,460,585	1,852,260,434	1,715,873,186	1,846,198,068
Union	1,639,442,876	1,627,211,294	1,546,119,283	1,604,257,818
Union	5,770,362,715	5,542,794,605	5,381,010,578	5,564,722,633
Union	1,708,905,528	1,726,381,542	1,676,931,905	1,704,072,992
Union	2,534,702,915	2,522,742,689	2,506,232,571	2,521,226,058
Union	3,039,311,173	2,773,343,894	2,604,631,634	2,805,762,234
Union	3,412,747,461	3,183,317,627	2,838,753,154	3,144,939,414
Union	1,655,244,105	1,489,435,765	1,339,662,732	1,494,780,867
Union	1,227,639,386	1,158,598,470	1,062,782,702	1,149,673,519
Union	3,980,726,362	3,995,264,386	3,853,410,436	3,943,133,728
Union	2,911,049,232	2,828,141,764	2,694,485,283	2,811,225,426
Union	6,797,201,785	6,950,683,166	6,853,657,029	6,867,180,660
Union	7,086,114,997	6,814,242,523	6,378,388,511	6,759,582,010
Union	7,346,532,407	7,290,103,315	7,173,604,438	7,270,080,053
Union	16,533,493	16,533,493	16,533,493	16,533,493
Warren	12,720,822,428	12,004,619,434	11,288,391,128	12,004,610,997
Warren	651,549,274	610,967,090	581,853,316	614,789,893
Warren	223,193,566	216,059,413	208,361,888	215,871,622
Warren	268,103,781	238,383,773	198,120,482	234,869,345
Warren	864,301,719	792,137,375	745,013,704	800,484,266
Warren	442,286,349	420,904,443	400,411,290	421,200,694
Warren	306,932,255	316,797,046	325,533,198	316,420,833
Warren	756,725,010	717,904,699	695,893,891	723,507,867
Warren	1,103,963,693	1,040,400,395	994,936,441	1,046,433,510
Warren	224,437,554	209,894,825	193,911,406	209,414,595
Warren	650,613,893	587,308,793	553,421,390	597,114,692
Warren	271,353,710	250,899,656	239,718,689	253,990,685
Warren	677,218,315	653,225,664	607,426,910	645,956,963
Warren	367,808,447	353,977,237	323,157,971	348,314,552
Warren	328,432,302	311,693,656	283,395,014	307,840,324
Warren	988,447,952	956,490,108	891,364,032	945,434,031
Warren	834,946,275	764,409,760	730,617,455	776,657,830
Warren	218,652,298	213,401,077	198,588,338	210,213,904
Warren	1,039,810,870	986,106,365	925,847,654	983,921,630
Warren	412,635,549	397,744,268	377,656,626	396,012,148

Warren	573,904,473	515,823,777	471,072,871	520,267,040
Warren	860,925,712	820,815,079	780,193,765	820,644,852
Warren	654,579,431	629,274,935	561,894,797	615,249,721

n the statement hereinafter mentioned called **the local unit**. This Annual Debt Statement is a true sta None 0 2.50% Arena Affordable Housing 3.00% 3.50% Air Port 4.00% Beach Electric Golf Course Harbor Marina Parking Recreation Sewer Solid Waste Swimming Pool Water Water & Sewer

Other

atement of